Athens County

Coordinated Transportation Plan

2022-2026

Lead Agency: Athens County Board of County Commissioners For more information about this plan please contact Bryan Hinkle, Athens-Hocking County Mobility Coordinator at 740-767-4500 or bryan.hinkle@hapcap.org Funding for the development of this plan was provided by the Ohio Department of Transportation

TABLE OF CONTENTS

Contents

Executive Summary	3
I. Geographic Area	5
II. Population Demographics	12
III. Assessment of Available Services	17
Existing Transportation Services	
List of Transportation Service Providers	
IV. Assessment of Community Support for Transit	57
Safety	59
Vehicles	60
Summary of Existing Resources	67
V. Assessment of Transportation Needs and Gaps	67
Local Demographic and Socio-Economic Data	68
Analysis of Demographic Data	71
General Public and Stakeholder Meetings/Focus Groups	71
Surveys	72
Athens County Transportation Survey for the General Public	72
Notable Comments	75
Notable Comments	76
Final Insights and Analysis of Data: General Population Survey	77
Athens County Transportation Survey for Individuals Age 60+	78
Notable Comments	81
Notable Comments	81
Final Insights and Analysis of Data: Individuals Age 60+	82
Athens County Transportation Survey for Individuals with Disabilities	82
Notable Comments	
Final Insights and Analysis of Data: Individuals with Disabilities	
Athens County Transportation Survey for Social Services and Non-Profits	
Notable Comments:	
Final Insights and Analysis of Data: Social Services / Non-Profit Survey	

Athens County Transportation Survey for Transportation Providers	90
Notable Comments:	95
Notable Comments:	95
Final Insights and Analysis of Data: Transportation Providers	
Athens County Transportation Survey for Businesses	96
Notable Comments:	
Final Insights and Analysis of Data: Businesses	
Athens County Express Transportation Survey	
Notable Comments	
Final Insights and Analysis of Data: Express	
Challenges to Coordinated Transportation	
Summary of Unmet Mobility Needs	
VI. Goals and Strategies	
Developing Strategies to Address Gaps and Needs	
Goal #1:	
Goal #2:	
Goal #3:	
Goal #4:	
Goal #5:	
Goal #6:	
Goal #7:	
Goal #8:	
Goal # 9	
Goal #10:	
VII. Plan Adoption	
Appendix A: List of Planning Committee Participants	
Agency Representation	
Appendix B: List of Annual Reviews and Plan Amendments	
Annual Review N/A	
Amendment N/A	
Appendix C: Definitions	

Executive Summary

This plan is the Public Transit-Human Services Transportation Plan for Athens County. The plan was initially developed in 2007-2008 and updated in 2013, 2017 and 2021. This plan fulfills the requirements of the Federal Transit Administration (FTA) under the Fixing America's Surface Transportation (FAST) Act, signed into law as a reauthorization of surface transportation programs through Fiscal Year 2020. According to requirements of the FAST Act, locally developed coordinated public transit-human services transportation plans must be updated to reflect the changes established by the FAST Act legislation. The FAST Act applies new programs and rules for all Fiscal Year 2016 funds and authorizes transit programs for five (5) years.

Transportation is a critical component of the communities in Athens County. Transportation provides access to jobs, education, health care, human services and allows all community members, including older adults and people with disabilities, to live independently and engage in community life. It is the purpose of this plan for local stakeholders to work collaboratively to do the following activities:

- 1. Identify all community resources including
 - Fixed-Route public transportation systems
 - Public door-to-door accessible van providers
 - Senior transportation programs
 - Veteran transportation programs
 - Transportation Network Company services
 - Inter-city transportation providers
 - Taxi services
 - Door-to-door transportation services
 - Ride share services
 - Non-Emergency Medical transportation services
 - Bikeway resources
 - Bike line access
 - Electric Vehicle charging infrastructure
 - Complete streets resources
 - Accessible sidewalks
 - Pedestrian and transportation safety resources
- 2. Identify and Prioritize community transportation needs
 - Expansion of transportation services throughout the county
 - Additional capacity for accessible, affordable, public door-to-door transit services
 - Extended morning, night, and weekend hours
 - Continuation of the Athens County Mobility Management Program
 - Education and outreach of services
 - Coordination of services
 - Higher frequency of buses on fixed-route systems
 - Implementation of the Athens County Active Transportation Plan
 - Expansion of existing and implementation of new bikeway networks

- Address energy and environmental concerns
- Implement lowered or free transportation fares
- 3. Establish a clear plan for achieving shared goals

Athens County will continue to coordinate efforts with all transportation providers to achieve the goals and needs as listed in this Coordinated Transportation Plan. Through partnerships and shared priorities, the county, cities, villages, residents, businesses, social service agencies, and transportation providers will work together towards achieving the goals as stated in this document. The Athens-Hocking County Mobility Management program will utilize this plan as a roadmap for future transportation initiatives throughout the county and region.

Fundamental to the Coordinated Transportation Plan process is the active and meaningful involvement of stakeholders. For projects selected for funding under the Section 5310 program, participation in planning activities must include participation and/or representation of the following, at minimum:

- Seniors;
- Individuals with disabilities;
- People with low incomes;
- Public, private and non-profit transportation providers;
- Human services providers;
- The general public;
- Social service agencies;
- Local businesses, and;
- Regional Planning organizations.

In order to ensure participation from the above groups the following stakeholder involvement activities were performed:

This plan was developed and adopted by the Athens County Coordinated Transportation Plan Planning Committee. The Athens County Coordinated Transportation Plan Planning Committee consisted of representatives from the following organizations:

- Athens City
- Athens City Disabilities Committee
- Athens County Board of Developmental Disabilities
- Athens County Children Services
- Athens County-City Health Department
- Athens County Public Libraries

- Athens County Department of Job and Family Services
- Athens County
- Buckeye Hills Regional Council
- Rural Action
- United Seniors of Athens County
- An individual with a disability
- An individual aged 60+

Additional information about the planning committee can be found in Appendix A.

Seven (7) group specific transportation surveys and an express survey were released to the public on August 11th, 2021 and remained open for responses until October 31st, 2021:

- General public
- Seniors
- Individuals with Disabilities
- Transportation Providers

- Social Service Providers / Non-Profits
- Businesses
- Express survey

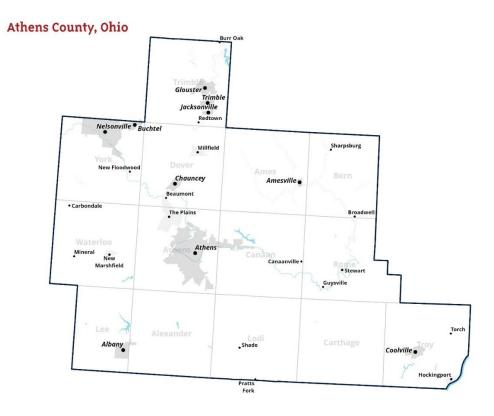
The surveys were distributed widely online due to the inability to host large gatherings. The surveys were advertised in Athens County using variety social media, print, short videos, and radio ads. Physical copies of the surveys were disturbed at the following locations:

- Athens County Public Library locations
- Athens County-City Health Department
- Southeastern Ohio Food Bank Meals-on-Wheels (Athens County only)
- Southeastern Ohio Food Bank congregate sites (Athens County only)
- Hocking Athens Perry Community Action (HAPCAP) Home Energy Assistance Program (HEAP) offices

Normally public meetings are held to gather data and information but due to the COVID-19 Pandemic and hire date of the Mobility Coordinator, in person meetings to update the Coordinated Plan were unable to be held in 2021. The current Mobility Coordinator, who was hired mid-December, did reach out to stakeholders and health and human service agencies via email and phone to discuss and receive current information needed to update the Coordinated Plan.

I. Geographic Area

Map 1: Basic map of the geographic area covered by the plan



Geographically, Athens County is located in Southeastern Ohio, in the Appalachian region of the state. It has a total area of 508 square miles, of which 504 square miles is land and 4.8 square miles is water and features steep, rugged hills, deeply dissected by stream valleys.

Due to its location in the Unglaciated Allegheny Plateau region of Ohio it's marked by steep hills and valleys in every part of the county, most dramatically on the Eastern side.

Much of Athens County is within the Hocking River watershed, with smaller areas in the Shade River and Raccoon Creek watersheds. Several streams, creeks, and rivers run through Athens County. The Southeastern section of the county makes contact with the Ohio River.

There are two cities identified:

• Athens City

Nelsonville

The City of Athens is the largest municipality in the county and serves as the county seat.

There are eight villages identified:

- Albany
- Amesville
- Buchtel
- Chauncey

- Coolville
- Glouster
- Jacksonville
- Trimble

There are five census-designated places identified:

- Hockingport
- Millfield
- New Marshfield

- Stewart
- The Plains

There are thirty unincorporated communities:

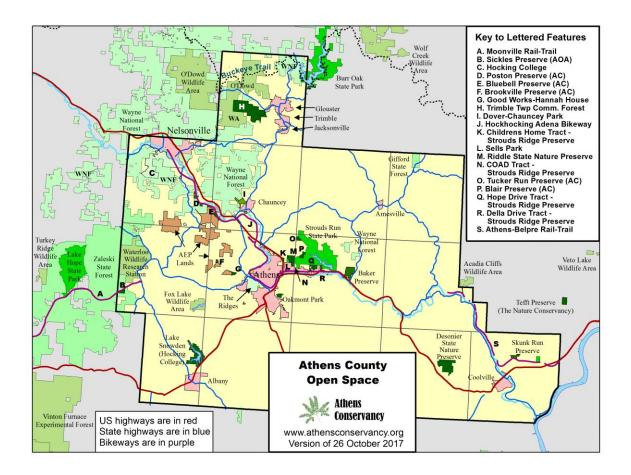
- Beaumont
- Beebe
- Bessemer
- Big Run
- Burr Oak
- Canaanville
- Carbondale
- Doanville
- Frost
- Garden
- Glen Ebon
- Guysville
- Hamley Run
- Hartleyville
- Hebardville

- Imperial
- Kilvert
- Lottridge
- Luhrig
- Mineral
- Modoc
- New England
- New Floodwood
- Pleasanton
- Pratts Fork
- Redtown
- Shade
- Sharpsburg
- Torch
- Utley

Regionally, Athens County is bordered by:

- Perry and Morgan Counties (North)
- Meigs County (South)
- Hocking and Vinton Counties (West)
- Washington County and the Ohio River, bordering West Virginia (East)

Map 2: Map of Athens County Public Lands and Trails Systems

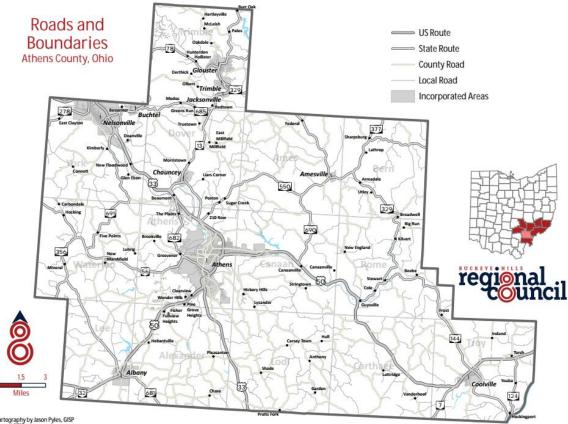


Athens County contains several federal and state lands including:

- Wayne National Forest
- Tom Jenkins Dam
- Belleville Lock and Dam Public Access
 Area
- Burr Oak State Park
- Strouds Run State Park
- Acadia Cliffs State Nature Preserve

- Fox Lake Wildlife Area
- Waterloo Wildlife Research Station
- Marie J. Desonier State Nature Preserve
- Riddle State Nature Preserve
- Gifford State Forest
- Waterloo State Forest
- Zaleski State Forest

Map 3: Map of Athens County Roads and Highways



Cartography by Jason Pyles, GISP August 2018 http://www.buckeyehilis.org | 740.374 9436 for information about data sources, please contact a GIS Specialist at Buckeye Hills

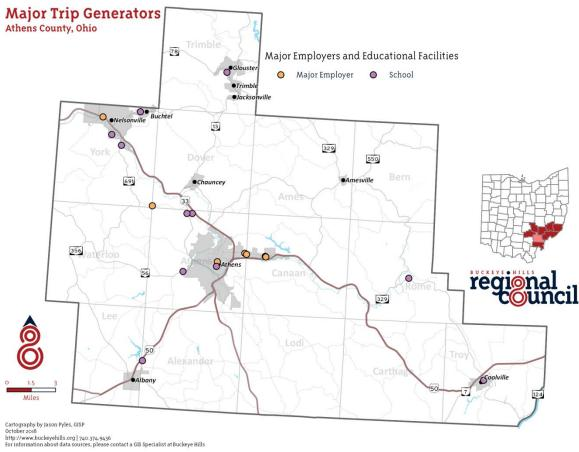
Athens County is serviced by three major highways: US33, US50, and US32.

US 33 spans from Hocking County (Northwest) to Meigs County (South) cutting through the mid-Southern region of the county. It continues on to Columbus connecting to major Interstates 70 and 71 and to Ravenswood, West Virginia connecting to I-77 and beyond.

State Route 50 and 32 extend from Vinton County (Southwest) to Washington County (Southeast). SR 50 and 32 continue onto Cincinnati to the West connecting to major Interstates 71, 74, and 75 and to Parkersburg, West Virginia connecting to Interstate 77 and beyond to the East.

Much of Athens County is serviced by county roads that connect villages such as Chauncey, Jacksonville, Trimble, Glouster, Amesville, Coolville and Albany. Often these roads contain sharp turns and hilly terrain with little lighting. Notable roads that connect the county include SR13, SR56, SR550, SR681, SR329, SR144 and SR356, some serving as the only roads connecting rural areas to major highways.

Map 4: Major trip generators in the geographic area



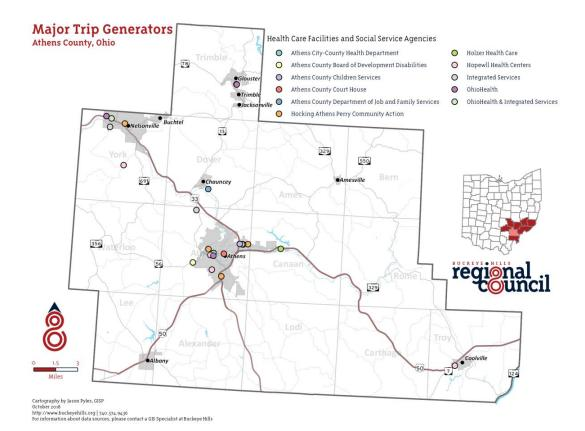
Major employers in Athens County include:

- **Rocky Boots Company** •
- Wal-Mart Stores Inc
- Kroger •
- Quidel •

Major education facilities in the county include:

- Ohio University •
- Hocking College •
- Tri-County Career Center •
- Athens City Schools •
- Federal Hocking Schools •
- **Alexander Schools** •

- Sunpower Inc
- **Global Cooling**
- City of Athens
- **Nelsonville-York Schools** •
- **Trimble Schools**
- **Amesville Schools**
- **Coolville Schools** .
- **Beacon School**



Major healthcare facilities including hospitals, mental health facilities, and urgent care branches include:

- OhioHealth
- Hopewell Health Centers
- OhioHealth & Integrated Services (Mary Hill Center)

Major social service agencies in the county include:

- Athens City-County Health Department
- Athens County Board of Developmental Disabilities
- Athens County Children Services
- Athens County Court House

- Integrated Services for Behavioral Health
- Athens City-County Health Department
- Holzer Health Care
- Athens County Department of Job and Family Services
- Hocking Athens Perry Community Action
- Integrated Services

Most major trip generators in the county are located in the city of Athens and the city of Nelsonville. In Athens City major trip generators are located mostly on East State Street, Richland Avenue, and Columbus Road. In Nelsonville they're located close to East Canal Street, Hocking Parkway, and around Public Square in the center of town.

Major employers in the rural areas of the county are local schools, strategically spread throughout the county to ensure that all areas are covered by a close district.

II. Population Demographics

To better assess demand for transit services in Athens County, specific characteristics of the population must be examined. Due to the 2020 Census Data being incomplete at the time of this report, the 2019 estimated Census data was used. This information will be updated during our annual review. Based on 2019 estimated numbers, Athens County has an estimated total population of 65,327 individuals. Projections show a minor decline in population totals over a twenty-year period (2020-2040). Of the total population in Athens County roughly 45% reside in the City of Athens (24,984) and in the City of Nelsonville (4,769).

Total Population		Estimate	d
Census		2014	64,783
1900	38,730	2015	65,886
1910	47,798	2016	66,352
1920	50,430	2017	66,503
1930	44,175	2018	65,519
1940	46,166	2019	65,327
1950	45,839		
1960	46,998		
1970	54,889	Projected	
1980	56,399	2020	66,720
1990	59,549	2030	66,320
2000	62,223	2040	64,830
2010	64,757		
2016	66,352		
2017	66,503	Athens (County Tot
2018	65,519		, pulation 1
2019	65,327		
2020	66,720	80,000	
2030	66,320	70,000	
2040	61,960	60,000	- 1 H

Chart 1: Total Population Current and Projected for Five Years

U.S. Census Bureau (2019).

Population 2014-2019 ACS 5-year estimate

Projected	
2020	66,720
2030	66,320
2040	64,830

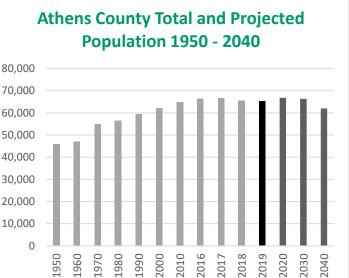


Chart 2: Total Population by Age Group

The average age of the population of Athens County is 30.5 years old with a majority (27.5%) falling in the 20 to 34-year-old category. Currently, there are an estimated 10,514 individuals aged 45 to 64 years old and 8,809 aged 65 years or more.

Population by Age	Number	Percent
ACS Total Population	65,327	100.0%
Under 5 years	2,906	4.4%
5 to 19 years	15,415	23.6%
20 to 34 years	17,948	27.5%
35 to 49 years	9,735	14.9%
50 to 64 years	10,514	16.1%
65 years and more	8,809	13.5%
Median Age	30.5	

*S0101 AGE AND SEX 2019 ACS 1-Year Estimates

Chart 3: Total Population by Race

89.7% of Athens County identifies as white. 8.4% of the population identifies as one or more of the following:

Population by Race	Number	Percentage
ACS Total Population	65,327	100.0%
White	58,603	89.7%
African-American	1,879	2.9%
Native American	582	0.9%
Asian	1,732	2.7%
Pacific Islander	0	0.0%
Other	0	0.0%
Two or More Races	1,266	1.9%
Hispanic (may be of any race)	1,265	1.9%
TOTAL MINORITY	6,724	10.3%

*DP05 DEMOGRAPHIC AND HOSING ESTIMATES 2019 ACS 1-Year Estimates

Chart 4: Number and percentage of people with disabilities

Of the total estimated population 65,327 approximately 9,337 (14.4%) individuals identify with having a disability. A majority of those individuals are in the age range of 18 to 34 years old. The most common disability types identified are individuals with cognitive difficulty and ambulatory difficulty.

	Total Population	With a disability	Percent with a disability
Total	64,644	9,337	14.44%
Male	31,640	4,275	13.51%
Female	33,004	5,062	15.34%
Age with a disability			
Under 5 years	2,906	0	
5 to 17 years	7,121	973	
18 to 34 years	25,973	1,906	
35 to 64 years	20,030	3,732	
65 to 74 years	5,212	874	
75 years and over	3,402	1,852	
Disability Type			
With a hearing difficulty	2,484		
With vision difficulty	1,793		
With cognitive difficulty	4,301		
With an ambulatory difficulty	3,737		
With a self-care difficulty	1,308		
With an independent living			
difficulty	2,777		

*S1810 DISABILITY CHARACTERISTICS 2019 ACS 1-Year Estimate

Chart 5: Number and percentage of households with incomes below the federal poverty level

Poverty Status of Families by Family Type by Presence of Related Children Number Percent Total Families 12,169 100% Family Income Below Poverty Level 2116 17.4% Married-couple families with own children 404 19.1% Male householder, no wife present, with own children 359 17.0% Female householder, no husband present, with own children 650 30.7% Families with no own children 703 33.2% *Ohio County Profiles

Prepared by The Office of Research

Chart 6: Number and percentage of individuals with incomes below the federal poverty level

Athens County is considered to be the poorest county in the state with a large percentage of the population living at or below the 200% Federal Poverty Guidelines:

	Total	Below poverty level	Percent below poverty level
	55,673	15,275	27.4%
AGE			
Under 18 years	9,925	2,899	29.2%
18-34 years	17,104	8,338	48.7%
35-64 years	20,030	3,661	18.3%
65 years and over	8,614	377	4.4%
SEX			
Male	27,873	9,227	33.1%
Female	27,480	9,036	32.9%

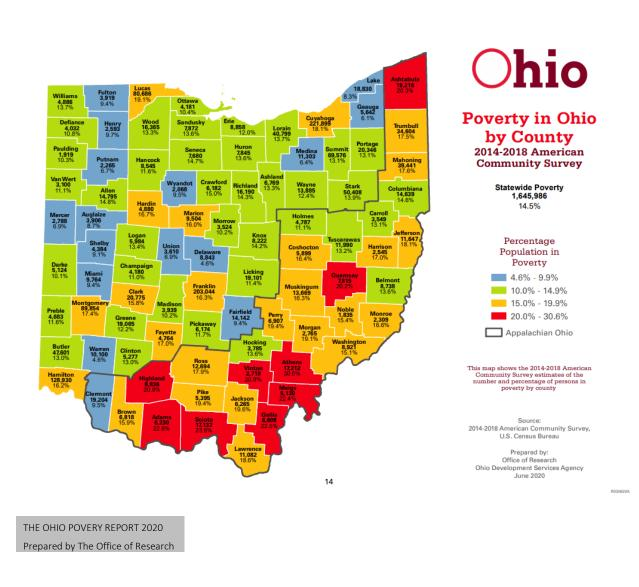


Chart 7: Percent of population that speak English "Less than very well"

English is spoken by a majority of residents in Athens County with close to 5% of the population speaking English less than "very well". Due to 2020 updated census data being unavailable at the time of this plan the last 5-year ACS estimates are being utilized.

Language Spoken at Home	Total	Percent
Population 5 years and over	62,316	
English Only	58,830	94.40%
Language other than English	3,486	5.60%
Speak English less than "very well"	1,162	1.90%
Spanish	646	1.00%

Speak English less than "very well"	130	0.20%
Other Indo-European languages	743	1.20%
Speak English less than "very well"	101	0.20%
Asian and Pacific Islander languages	1,545	2.50%
Speak English less than "very well"	720	1.20%
Other Languages	552	0.90%
Speak English less than "very well"	211	0.30%
		0.00,0

*DP02 SELECTED SOCAIL CHARACTERISTICS IN THE UNITED STATES

2011-2015 American Community Survey 5-Year Estimate

III. Assessment of Available Services

Conducting an evaluation of service provider capabilities and analyzing the existing gaps and duplications of services for transportation resources in each community, provides transportation planners with the information needed to implement changes that will improve the network of transportation resources and services in Athens county and across county lines.

The lead agency identified stakeholders to participate in the assessment of available services. These stakeholders included those who were represented in the current or past planning committees, as well as others who the planning committee identified as being appropriate stakeholders.

Interviews were conducted with each of the identified stakeholders.

The purpose of the interview was to offer the stakeholders an opportunity to discuss the specific transportation services, gaps, needs, and priorities for their respective service areas or communities.

When applicable, information reported in the previous coordinated plan was used to supplement information gathered during this planning effort.

COVID-19 PANDEMIC UPDATES

Due to the COVID-19 pandemic many transportation provider's services have been greatly impacted. Fares, operation days and times, and contract services may differ from those listed in this document as the situation is ever evolving. For questions regarding services that may have changed or discontinued please contact providers directly or contract the Athens-Hocking Mobility Coordinator, Bryan Hinkle at bryan.hinkle@hapacap.org.

Existing Transportation Services

The following information is based on tabulations from the survey and interview results. A total of 46 organizations provided information about their services.

List of Transportation Service Providers

Agency Name: Alexander School District
 Transportation Service Type: Fixed-route school transportation
 Other Services Provided: None
 Contact Information: 740-698-8831
 Hours: Based on school hours
 Service Area: Ohio
 Eligibility Requirements: Only available for students and staff
 Web-site: www.alexanderschools.org

2. Agency Name: Area Agency on Aging
 Transportation Service Type: Provides transportation waivers and transportation referrals. Manages the PASSPORT Program.
 Other Services Provided: None
 Contact Information: 1-800-331-2644
 Hours: 24/7

Service Area: Ohio Eligibility Requirements: Seniors and Medicaid recipients Web-site: www.buckeyehills.org/aging/

3. Agency Name: Athens City-County Health Department
Transportation Service Type: Provides waivers, vouchers, and referrals
Other Services Provided: Safety training, car seat training, Creating Healthy Communities
Contact Information: 740-592-4431
Hours: Monday – Friday, 8am – 4pm
Service Area: Athens County
Eligibility Requirements: None, open to the public
Web-site: www.athenspublichealth.org

4. Agency Name: Athens City School District
Transportation Service Type: Fixed-route school transportation
Other Services Provided: None
Contact Information: 740-797-4128
Hours: Based on school hours and events
Service Area: Ohio
Eligibility Requirements: Only available for students and staff
Web-site: www.athenscsd.org

5. Agency Name: Athens County Board of Developmental Disabilities – Beacon School Transportation Service Type: Fixed-route school transportation
Other Services Provided: Referrals, vouchers, public transit tickets
Contact Information: 740-594-3539
Hours: Based on school hours and events
Service Area: Athens County

Eligibility Requirements: Only available for students and staff **Web-site:** <u>www.athenscbdd.org</u>

6. Agency Name: Athens County Children Services
Transportation Service Type: Door-to-door
Other Services Provided: Vouchers, public transit tickets
Contact Information: 740-592-3061
Hours: Dependent on need and funding
Service Area: Ohio
Eligibility Requirements: Only available for agency clients
Web-site: www.athenschildrenservices.com

7. Agency Name: Athens County Department of Job and Family Services

Transportation Service Type: Medicaid transportation, door-to-door Other Services Provided: Gas vouchers, purchasing services Contact Information: 740-677-4206 Hours: Based on appointments Service Area: Ohio Eligibility Requirements: Must qualify under Job and Family Services guidelines Web-site: http://www.jfs.athensoh.org/county_services/transportation_services.php

8. Agency Name: Athens County Head Start (Hocking Athens Perry Community Action)
Transportation Service Type: Fixed-route school transportation
Other Services Provided: Free car seat program
Contact Information: 740-592-1124
Hours: Based on school hours and events
Service Area: Athens County
Eligibility Requirements: Only available for students and staff
Web-site: https://hapcap.org/child-development/head-start/

9. Agency Name: Athens County Re-Entry / Ohio Means Jobs (Athens County Department of Job and Family Services)
Transportation Service Type: Purchases transportation from other providers, provides vouchers, bus passes and tickets
Other Services Provided: Referral and training services
Contact Information: 740-797-1405
Hours: Monday – Friday 8:00am to 4:00pm
Service Area: Athens County
Eligibility Requirements: Only available for qualifying community members
Web-site: http://www.jfs.athensoh.org/county_services/reentry_program.php

10. Agency Name: Athens Go-To Cab Transportation Service Type: Taxi service, door-to-door, contract services Other Services Provided: None Contact Information: 740-594-8294 Hours: 24/7 Service Area: Ohio Eligibility Requirements: None, open to the public Web-site: www.athensgotocab.com

11. Agency Name: Athens-Hocking Mobility Management Program (Hocking Athens Perry Community Action)
Transportation Service Type: Provides referrals, outreach, and travel training
Other Services Provided: Advocacy for transportation
Contact Information: 740-594-8499
Hours: Monday – Friday, 8:00am to 4:00pm
Service Area: Ohio
Eligibility Requirements: None, open to the public
Web-site: www.athensmobility.com

3

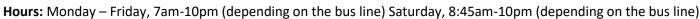
12. Agency Name: Athens on Demand Transit (Hocking Athens Perry Community Action)
Transportation Service Type: Door-to-door
Other Services Provided: Para-transit service for Athens Public Transit
Contact Information: 740-597-2404
Hours: Monday – Friday, 7:30am – 8:30pm, Saturday 9:00am – 4:00pm
Service Area: Athens County
Eligibility Requirements: None, open to the public
Web-site: https://hapcap.org/transportation/athens-on-demand/

13. Agency Name: Athens Public Transit (Hocking Athens Perry Community Action)

Transportation Service Type: Fixed-route system

Other Services Provided: Para-transit service, Bobcat pass, apartment complex transportation

Contact Information: 740-594-2424



Service Area: Athens City, The Plains, Chauncey, Nelsonville, Albany Eligibility Requirements: None, open to the public Web-site: www.athenstransit.org

14. Agency Name: Athens Veterans Association
Transportation Service Type: Door-to-door
Other Services Provided: Vouchers, referrals
Contact Information: 740-773-1141
Hours: Monday – Friday 8am-5pm
Service Area: State of Ohio
Eligibility Requirements: Only for veterans who qualify financially
Web-site: N/A

15. Agency Name: Athens Veterans Services
Transportation Service Type: Provides transportation referrals, purchases transportation
Other Services Provided: None
Contact Information: 740-592-3216
Hours: Monday – Friday 8am-5pm
Service Area: Athens County
Eligibility Requirements: Only for veterans who qualify financially
Web-site: https://www.athensveteransservicesoh.org/transportation-rsvp

16. Agency Name: The Athens Village
Transportation Service Type: Provides vouchers and referrals, contracts with providers
Other Services Provided: None
Contact Information: 740-447-0500
Hours: 24/7
Service Area: Athens County
Eligibility Requirements: Must be a member and a senior

Web-site: http://theathensvillage.org/

17. Agency Name: Buckeye Hills Regional Council
Transportation Service Type: Provides waivers, vouchers, and referrals, Passport Program
Other Services Provided: Regional transportation planning
Contact Information: 1-800-331-2644
Hours: Monday – Friday 8am-4:30pm
Service Area: Athens, Hocking, Meigs, Monroe, Morgan, Noble, Perry, Washington counties
Eligibility Requirements: None, open to the public
Web-site: www.buckeyehills.org

18. Agency Name: Daybreak Transportation Services LLC
Transportation Service Type: Door-to-door, ambulette services, bariatric vehicles
Other Services Provided: None
Contact Information: 740-401-9285
Hours: Based on appointments
Service Area: Ohio
Eligibility Requirements: None, open to the public
Web-site: www.daybreakambulette.com

19. Agency Name: Echoing Connections
Transportation Service Type: Door-to-door
Other Services Provided: None
Contact Information: 740-327-2311
Hours: Based on events and appointments
Service Area: Ohio
Eligibility Requirements: Only available for agency clients
Web-site: www.ehvi.org/adult-day-services/echoing-connections-of-southeast-ohio

20. Agency Name: Federal-Hocking School District

Transportation Service Type: Fixed-route student transportation

Other Services Provided: None

Contact Information: 740-662-6691 **Hours:** Dependent on school hours



Service Area: Ohio Eligibility Requirements: Only available for students and staff Web-site: www.fedhock.com

21. Agency Name: GoBus (Hocking Athens Perry Community Action) Transportation Service Type: Inter-City bus Other Services Provided: None Contact Information: 1-888-95-GOBUS Hours: Hours vary Service Area: Ohio Eligibility Requirements: None, open to the public Web-site: www.ridegobus.com

22. Agency Name: Good Works
Transportation Service Type: Provides vouchers and purchasing transportation from other providers
Other Services Provided: Car ownership assistance via volunteer hours
Contact Information: 740-541-0816
Hours: N/A
Service Area: Athens County
Eligibility Requirements: Only available for agency clients
Web-site: www.good-work.net

23. Agency Name: Green Cab Transportation Service Type: Taxi service, ambulette service Other Services Provided: Medicaid transportation services, DD waivers, passport

Contact Information: 740-594-7339 Hours: 24/7 Service Area: Ohio Eligibility Requirements: None, open to public Web-site: https://www.facebook.com/AthensGreenCab/

24. Agency Name: HAVAR Transportation Service Type: Door-to-door Other Services Provided: None Contact Information: 740-594-3433 Hours: Monday – Friday 7:30am-7:30pm Service Area: Athens County Eligibility Requirements: Only available for agency clients Web-site: www.havar.org

25. Agency Name: Hocking College Transportation Service Type: Transportation for students Other Services Provided: None Contact Information: 740-753-3591 Hours: Dependent on events Service Area: Ohio Eligibility Requirements: Only available to students and staff Web-site: www.hocking.edu

26. Agency Name: Holzer Hospital (Athens County)
Transportation Service Type: Provides referrals to transportation providers
Other Services Provided: None
Contact Information: 740-589-3100

Hours: 24/7 Service Area: N/A Eligibility Requirements: Only available to agency clients Web-site: <u>www.holzer.org</u>

27. Agency Name: Hopewell Health Centers (Athens County)
Transportation Service Type: Medical transportation, provides vouchers, transit training
Other Services Provided: None
Contact Information: 740-592-3091
Hours: Dependent on appointments and need
Service Area: Athens, Hocking, and Vinton counties
Eligibility Requirements: Only available to agency clients
Web-site: www.hopewellhealth.org

28. Agency Name: Integrated Services
Transportation Service Type: Door-to-door, provides referrals to transportation providers and voucher programs
Other Services Provided: None
Contact Information: 740-594-6807
Hours: Dependent on need
Service Area: Ohio
Eligibility Requirements: Only available for agency clients
Web-site: www.integratedservice.org

29. Agency Name: The Laurels of Athens
Transportation Service Type: Door-to-door transportation
Other Services Provided: None
Contact Information: 740-592-1000
Hours: 24/7
Service Area: Ohio
Eligibility Requirements: Only available to residents

Web-site: https://www.laurelsofathens.com/

30. Agency Name: The Lindley Inn
Transportation Service Type: Door-to-door transportation
Other Services Provided: None
Contact Information: 740-797-9701
Hours: 24/7
Service Area: Ohio
Eligibility Requirements: Only available to residents
Web-site: https://www.lindleyinnathens.com/

31. Agency Name: Lyft
Transportation Service Type: Transportation Network Company (TNC) Services
Other Services Provided: None
Contact Information: 855-865-9553
Hours: 24/7
Service Area: Ohio
Eligibility Requirements: None, open to the public
Web-site: www.lyft.com

32. Agency Name: My Sister's Place
Transportation Service Type: Purchases services from transportation providers and provides vouchers
Other Services Provided: None
Contact Information: N/A
Hours: 24/7
Service Area: N/A
Eligibility Requirements: Only available to agency clients
Web-site: www.mspathens.org

33. Agency Name: Nelsonville-York School District Transportation Service Type: Fixed-route student transportation Other Services Provided: None Contact Information: 740-753-2106 **Hours:** Dependent on school hours



Eligibility Requirements: Only available for students and staff Web-site: http://www.nelsonvilleyork.k12.oh.us/

Service Area: Ohio

34. Agency Name: Ohio Health Hospitals (Athens County) Transportation Service Type: Purchases services from providers Other Services Provided: None Contact Information: 740-593-1611 Hours: Dependent on day and time of services needed Service Area: Ohio Eligibility Requirements: None, open to the public Web-site: www.ohiohealth.com

35. Agency Name: Ohio University Transportation Service Type: Fixed-route, door-to-door, rental, and purchasing transportation from another provider Other Services Provided: None Contact Information: 740-593-1611 Hours: Dependent on service and events Service Area: Athens City

Eligibility Requirements: Only available for students, faculty, and staff Web-site: www.ohio.edu/transportation

36. Agency Name: Passion Works **Transportation Service Type:** Provides referrals to providers Other Services Provided: None Contact Information: 740-592-3673 Hours: Monday-Friday 9am-5pm Service Area: Athens City Eligibility Requirements: Only available for program clients Web-site: www.passionworks.org

37. Agency Name: Personnel Plus (Athens County Board of Developmental Disabilities)
Transportation Service Type: Purchases transportation from other providers, transit training
Other Services Provided: None
Contact Information: 740-592-3416
Hours: Monday-Friday 8am-4pm
Service Area: Athens County
Eligibility Requirements: Only available for program clients
Web-site: www.athenscbdd.org/services-for-adults/personnelplus/

38. Agency Name: RHDD (Residential Home for the Developmentally Disable, Inc.)
Transportation Service Type: Door-to-door
Other Services Provided: None
Contact Information: 740-452-5133
Hours: Based on appointments
Service Area: Ohio
Eligibility Requirements: Only available for agency clients
Web-site: www.hassemanmarketing.wixsite.com/rhdd

39. Agency Name: RSVP (Retired Seniors Volunteer Program) Transportation Program (Corporation for Ohio Appalachian Development)
 Transportation Service Type: Volunteer Driver Service, Medicaid transportation
 Other Services Provided: None
 Contact Information: 740-594-8499

Hours: Based on appointments Service Area: Ohio Eligibility Requirements: Must qualify with Job and Family Services or under contract services Web-site: www.coadinc.org/senior-programs/retired-senior-volunteer

40. Agency Name: Salvation Army Transportation Service Type: Provides vouchers, referrals, and transportation assistance Other Services Provided: None Contact Information: 740-797-1305 Hours: 24 hours Service Area: Athens and Meigs counties Eligibility Requirements: Must meet eligibility requirements Web-site: www.salvationarmyusa.org/usn/

41. Agency Name: The Sech-Kar Company Transportation Service Type: Non-Medical Transportation and door-to-door service Other Services Provided: None Contact Information: 740-753-9993 Hours: Monday –Friday 6:30am-4:00pm Service Area: Athens County Eligibility Requirements: Only available to agency clients Web-site: www.sechkar.com/index.html

42. Agency Name: The Summit at Coates Run Apartments
Transportation Service Type: Purchases transportation for another provider
Other Services Provided: None
Contact Information: 740-594-3030
Hours: Monday-Thursday 7:00am-9:30pm, Friday 7:00am-2:30am, Saturday 9:30pm-2:30am
Service Area: Athens City

Eligibility Requirements: None, open to the public Web-site: <u>www.summitatcoatesrun.com</u>

43. Agency Name: Trimble School District **Transportation Service Type:** Fixed-route student transportation

Other Services Provided: None Contact Information: 740-767-2525 Hours: Dependent on school hours



Service Area: Ohio Eligibility Requirements: Only available for students and staff Web-site: http://www.trimble.k12.oh.us/

 44. Agency Name: United Seniors of Athens County

 Transportation Service Type: Door-to-door services

 Other Services Provided: None

 Contact Information: 740-594-3535

 Hours: Monday – Friday 8am-4pm

 Service Area: Athens County

Eligibility Requirements: Must be 60+ and pass an assessment **Web-site:** <u>www.seorf.ohiou.edu/~usac</u>

45. Agency Name: University Commons
Transportation Service Type: Fixed-route residential transportation
Other Services Provided: None
Contact Information: 740-593-7571
Hours: Dependent on Ohio University schedules
Service Area: Athens City
Eligibility Requirements: Only available for residents
Web-site: http://www.oucommons.com/

46. Agency Name: University Courtyard Apartments
Transportation Service Type: Purchasing service from other providers
Other Services Provided: None
Contact Information: 740-249-2485
Hours: Monday – Wednesday 7:00am-10:30pm, Thursday-Friday 7:00am-3:30am, Saturday 10:30pm-3:30am
Service Area: Athens City
Eligibility Requirements: Only available for Courtyard residents
Web-site: http://www.ucourtyardathens.com/

The table below provides a summary of the characteristics of the participating transportation providers and organizations that purchase transportation on behalf of consumers.

Table 1: Organizational	Characteristics
-------------------------	-----------------

Agency Name	Directly Operates Transportation (Yes/No)	Purchases Transportation from Another Agency (if Yes, Who?)	Legal Authority (Private Non- Profit, Private For-Profit, Public Non-Profit,)	Number of Annual One-Way Passenger Trips	Average Number Trip Denials per Week	Are Vehicles Only Available for Human Service Agency Clients (Y/N)*
1. Alexander	Yes	Νο	Government	Х	x	Yes
School District			Entity			
2. Area Agency on	No	Yes, 1 st Choice	Public Non-Profit	Х	Х	Yes
Aging		Home, Athens				
		Go-To Cab,				
		Daybreak, Green				
		Cab, AODT				
3. Athens City-	No	No	Public Non-Profit	Х	X	X
County Health						
Department						
4. Athens City	Yes	No	Public Non-Profit	X	X	Yes
Schools						

		Purchases	Legal Authority			Are Vehicles Only
	Directly Operates	Transportation	(Private Non-	Number of	Average Number	Available for
Agency Name	Transportation	from Another	Profit, Private	Annual One-Way	Trip Denials per	Human Service
	(Yes/No)	Agency (if Yes,	For-Profit, Public	Passenger Trips	Week	Agency Clients
		Who?)	Non-Profit,)			(Y/N)*
5. Athens County	Yes	Yes, AODT and	Public Non-Profit	Х	X	Yes
Board of		ΑΡΤ				
Developmental						
Disabilities						
6. Athens County	Yes	Yes, AODT and	Public Non-Profit	X	X	Yes
Children Services		ΑΡΤ				
7. Athens County	Yes	Yes, GreenCab,	Public Non-Profit	X	X	No, general
Department of		Hopewell, RSVP				public options
Job and Family						available
Services						
8. Athens County	Yes	No	Public Non-Profit	X	X	Yes
Head Start						
(HAPCAP)						
9. Athens County	No	Yes, APT and	Public Non-Profit	X	X	X
Re-Entry (ACDJFS)		AODT				
10. Athens Go-To	Yes	No	Private For-Profit	X	X	No, open to the
Cab						general public
11. Athens-	No	No	Public Nor-Profit	X	X	X
Hocking Mobility						
Management						
12. Athens on	Yes	No	Public Non-Profit	12,648	8	No, open to the
Demand Transit						general public
(HAPCAP)						
13. Athens Public	Yes	No	Public Non-Profit	98,709	X	No, open to the
Transit (HAPCAP)						general public
14. Athens	No	Yes, RSVP	Public Non-Profit	X	X	Yes
Veterans						
Association						

	Directly Operates	Purchases Transportation	Legal Authority (Private Non-	Number of	Average Number	Are Vehicles Only Available for
Agency Name	Transportation (Yes/No)	from Another Agency (if Yes, Who?)	Profit, Private For-Profit, Public Non-Profit,)	Annual One-Way Passenger Trips	Trip Denials per Week	Human Service Agency Clients (Y/N)*
15. Athens	No	Yes, RSVP	Public Non-Profit	X	X	Yes
Veterans Services						
16. Athens Village	No	Yes, AODT	Private Non- Profit	X	X	Yes
17. Buckeye Hills	No	Yes, 1 st Choice	Public Non-Profit	X	X	X
Regional Council		Home, Athens Go-To Cab, Daybreak, Green				
18. Daybreak	Yes	Cab, AODT No	Private For-Profit	x	x	No, open to the
Transportation	165	NO	Flivale FUI-FIUIL	^	^	general public
Services LLC						general public
19. Echoing	Yes	No	Public Non-Profit	X	X	Yes
Connections	Mar	NL.		X	Y	No
20. Federal Hocking School District	Yes	Νο	Public Non-Profit	x	x	Yes, students and staff
21. GoBus (HAPCAP)	Yes	No	Public Non-Profit	104,906 (2019) 27,532 (2020)	x	No, open to general public
22. Good Works	No	Yes, AODT and APT	Private Non- Profit	Х	X	x
23. GreenCab	Yes	No	Private For-Profit	X	x	No, open to the general public
24. HAVAR	Yes	No	Public Non-Profit	X	Х	Yes
25. Hocking College	Yes	No	Public Non-Profit	X	X	Yes, students and staff
26. Holzer Hospital (Athens County)	No	Yes, AODT and APT	Public Non-Profit	х	х	x

		Purchases	Legal Authority			Are Vehicles Only
	Directly Operates	Transportation	(Private Non-	Number of	Average Number	Available for
Agency Name	Transportation	from Another	Profit, Private	Annual One-Way	Trip Denials per	Human Service
U ,	(Yes/No)	Agency (if Yes,	For-Profit, Public	Passenger Trips	Week	Agency Clients
		Who?)	Non-Profit,)			(Y/N)*
27. Hopewell	Yes	Yes, AODT and	Public Non-Profit	X	Х	Yes
Health Centers		ΑΡΤ				
28. Integrated	No	Yes, AODT and	Public Non-Profit	X	X	x
Services		ΑΡΤ				
29. The Laurels of	Yes	No	Private For-Profit	X	X	Yes
Athens						
30. The Lindley	Yes	No	Private For-Profit	X	Х	Yes
Inn						
31. Lyft	Yes	No	Private For-Profit	Х	Х	No, open to
						general public
32. My Sister's	No	Yes, AODT and	Public Non-Profit	Х	Х	X
Place		ΑΡΤ				
33. Nelsonville-	Yes	No	Public Non-Profit	Х	Х	Yes, students and
York School						staff
District						
34. OhioHealth	No	Yes, AODT and	Public Non-Profit	Х	Х	X
O'Bleness		ΑΡΤ				
35. Ohio	Yes	Yes, APT	Private Non-	5259 (2020)	Х	No, open to
University			Profit			general public
36. Passion Works	Νο	Yes, AODT	Private Non- Profit	X	X	X
37. Personnel	No	Yes, AODT and	Public Non-Profit	X	X	Х
Plus (ACBDD)		ΑΡΤ				
38. RHDD	Yes	No	Public Non-Profit	X	Х	Yes
39. RSVP (COAD)	Yes	No	Public Non-Profit	X	X	No, open to
						general public
40. Salvation	Yes	No	Public Non-Profit	X	X	Yes
Army						

Agency Name	Directly Operates Transportation (Yes/No)	Purchases Transportation from Another Agency (if Yes, Who?)	Legal Authority (Private Non- Profit, Private For-Profit, Public Non-Profit,)	Number of Annual One-Way Passenger Trips	Average Number Trip Denials per Week	Are Vehicles Only Available for Human Service Agency Clients (Y/N)*
41. The Sech-Kar	Yes	Νο	Public Non-Profit	X	X	Yes
Company						
42. The Summit	No	Yes, APT	Private For-Profit	47,219 Fall	Х	No, open to
Apartments				Semester (2019)		residents and the
-				78,394 Spring		general public
				Semester (2019)		
				7,054 Summer		
				Semester (2019)		
43. Trimble	Yes	No	Public Non-Profit	X	X	Yes
School District						
44. United	Yes	Yes, AODT	Public Non-Profit	511 (2020)	X	No, open to the
Seniors of Athens						all seniors
County						
45. University	No	Yes, APT	Private For-Profit	X	X	Yes, only
Commons						residents
46. University	No	Yes, APT	Private For-Profit	34,246 Fall	X	No, open to
Courtyard				Semester (2019)		residents and the
				55,268 Spring		general public
				Semester (2019)		

* Answering "Yes" indicates that your agency is closed door. Your agency is considered closed door if you ONLY provide transportation to your facility as a courtesy or if you ONLY serve a particular clientele that are enrolled in your agency programs (i.e. members of a sheltered workshop, or residents in a nursing home). Answering "No" indicates that your agency is open door. This means the service is open to the public or a segment of the general public defined by age, disability, or low income. For example, if an agency provides general transportation for anyone in

the community who is over the age of 60, they are considered "open door". For example, an individual who is 60 or over can request transportation to a doctor's appointment or the grocery store regardless of their affiliation with your agency.

The participating organizations provide a wide range of transportation including fixed route, ADA paratransit, demand response, on-demand, and human service agency fixed routes. 30 of the participating organizations provide services on weekdays. 18 operate transportation on Saturdays and 9 on Sundays. Evening services after 5pm are operated by 14 organizations. The following table depicts the transportation service characteristics by agency.

Agency Name	Mode of Service	Days & Hours of Operation	Provides Medicaid- Eligible Trips (Y/N)	Level of Passenger Assistance Provided	Training Courses Required for Drivers
1. Alexander School	Fixed-Route	M-F	No	Boarding, departing,	CDL, CPR, First Aide, Blood
District	*Students Only*	Dependent on		wheelchair assistance (2	Borne Pathogens training
		school hours and		trained aids)	
		events			
2. Area Agency on Aging	Referral and	Dependent on	Yes	Dependent on contracted	Dependent on contracted
	contract services	contracted		provider	provider
		provider			
3. Athens City-County	Referral and	X	Х	X	X
Health Department	voucher services				
4. Athens City Schools	Fixed-Route	M-F	No	Boarding, departing,	CPR, First Aide, Blood
	Students Only	Dependent on		wheelchair assistance	Borne Pathogens training
		school hours and			
		events			
5. Athens County Board	Fixed-Route	M-F	No	Boarding, departing,	CPR, First Aide, Blood
of Developmental	*Students Only*	Dependent on		wheelchair assistance,	Borne Pathogens training
Disabilities – Beacon		school hours and		seatbelt assistance	
School		events			
6. Athens County	Door-to-door	Dependent on	No	X	X
Children Services	*Clients Only*	need			

Table 2: Transportation Service Characteristics

Agency Name	Mode of Service	Days & Hours of Operation	Provides Medicaid- Eligible Trips (Y/N)	Level of Passenger Assistance Provided	Training Courses Required for Drivers
7. Athens County Department of Job and Family Services	Door-to-door	Dependent on need	Yes	Boarding, departing	Vehicle operations, customer service / ADA requirements, safety
8. Athens County Head Start (HAPCAP)	Fixed-Route *Students Only*	M-F	Νο	Boarding, departing, wheelchair assistance, seat belt assistance	CDL and required training annually
9. Athens County Re- Entry (ACDJFS)	Referral services	Х	х	x	x
10. Athens Go-To Cab	Door-to-door	24/7	Yes	X	X
11. Athens-Hocking Mobility Management	Referral and transit training services	M-F 8am – 4pm	Νο	x	x
12. Athens on Demand Transit (HAPCAP)	Door-to-door	M-F 7:30am-8:30pm Saturday 9am-4pm	No	Boarding, departing, wheelchair assistance, seatbelt assistance	Vehicle operations, customer service / ADA requirements, safety
13. Athens Public Transit (HAPCAP)	Fixed-Route	M-F 7am-10pm Saturday 8:45am-10pm	No	Wheelchair assistance	Vehicle operations, customer service / ADA requirements, safety
14. Athens Veterans Association	On-demand *Veterans Only*	Dependent on need – RSVP contract service	No	RSVP services	RSVP services
15. Athens Veterans Services	Referrals and purchases transportation	M-F 7am-4pm	X	X	X
16. Athens Village	Referrals and purchases contract services	On-demand contract service with AODT	Х	X	X

Agency Name	Mode of Service	Days & Hours of Operation	Provides Medicaid- Eligible Trips (Y/N)	Level of Passenger Assistance Provided	Training Courses Required for Drivers
17. Buckeye Hills Regional Council	Referral and purchases contract services	PASSPORT – Dependent on contracted provider	Yes	Dependent on contracted provider	Dependent on contracted provider
18. Daybreak Transportation Services LLC	Door-to-door, NEMT	M-F 8am-4:30pm Weekends possible	No	Boarding, departing, wheelchair assistance, seatbelt assistance, drivers wait with passengers	CPR, DRIVE Training, defensive driving, on the job training
19. Echoing Connections	Door-to-Door, NEMT	Dependent on needs and scheduled events	Yes	Boarding, departing, wheelchair assistance, seatbelt assistance, support staff, drivers wait with passengers	Wheelchair tie down training, CPR First Aid, Blood Born Pathogen, Crisis Prevention Intervention training
20. Federal Hocking School District	Fixed-route *Students Only*	M-F 7am – 4pm	No	Boarding, departing, wheelchair assistance	CDL, CPR, First Aide, Blood Borne Pathogens training
21. GoBus (HAPCAP)	Fixed-route Inter-city	Dependent on route 365 / year	No	Boarding, departing, wheelchair assistance, seatbelt assistance, baggage assistance	Customer service, DRIVE, Safety, Passenger assistance, Safe driving, First Aid
21-a. GoBus (HAPCAP) – Barons Bus	Fixed-route Inter-city	24/7	No	Boarding, departing, wheelchair assistance, seatbelt assistance, baggage assistance	Customer service, DRIVE, Safety, Passenger assistance, Safe driving, First Aid
21-b. GoBus (HAPCAP) – Miller Transportation	Fixed-route Inter-city	24/7	No	Boarding, departing, wheelchair assistance, seatbelt assistance, baggage assistance	Customer service, DRIVE, Safety, Passenger assistance, Safe driving, First Aid

Agency Name	Mode of Service	Days & Hours of Operation	Provides Medicaid- Eligible Trips (Y/N)	Level of Passenger Assistance Provided	Training Courses Required for Drivers
22. Good Works	Referrals and purchasing transportation	Х	No	х	×
23. GreenCab	Door-to-door, NEMT	Dependent on scheduling	Yes	x	x
24. HAVAR (2020)	On-Demand *Clients only*	M-F 7:30am- 7:30pm	Yes	Boarding, departing, wheelchair assistance	Vehicle operations, customer service / ADA requirements, safety
25. Hocking College (2020)	On-Demand *Students Only*	Dependent on need /events	No X		No
26. Holzer Hospital (Athens County) (2020)	Referral Services	24/7	Yes	x	x
27. Hopewell Health Centers	On-Demand *Clients Only*	Dependent on need	Yes	x	x
28. Integrated Services	On-Demand *Clients only*	M-F 9am-5pm	No	x	X
29. The Laurels of Athens	Door-to-door	24/7	No	x	x
30. The Lindley Inn	Door-to-door	24/7	No	Х	x
31. Lyft	Ride-Share, door-to-door	24/7 Dependent on driver availability	No	X	X
32. My Sister's Place	Referrals and purchases transportation	X	Х	X	X
33. Nelsonville-York School District	Fixed-Route *Students only*	Dependent on school	No	Boarding, departing, wheelchair assistance	CDL, CPR, First Aide, Blood Borne Pathogens training

Agency Name	Mode of Service	Days & Hours of Operation	Provides Medicaid- Eligible Trips (Y/N)	Level of Passenger Assistance Provided	Training Courses Required for Drivers
34. OhioHealth O'Bleness	Referrals, purchases contract services	M-F 7:30am-8:30pm Saturday 9am-4pm	No	AODT services	AODT services
35. Ohio University – CATS	Fixed-Route – Campus Shuttle	d-Route – M-F		Boarding, departing, wheelchair assistance	CDL (Airbrakes and Passenger Endorsements)
35-a. Ohio University – CATCAB	Door-to-door *OU only*	M-F 7:30am – 11pm Sat-Sun 6pm – 11pm	No	Boarding, departing, wheelchair assistance	CPR, First Aide, Blood Borne Pathogens training
35-b. Ohio University – CATS Late Night	On-demand *OU only*	M-F 5:30pm-11pm Sat-Sun 6pm-11pm	No	Boarding, departing	CPR, First Aid, Blood Borne Pathogens training
35-c. Ohio University – Charter Services	Door-to-door *OU only*	Dependent on request	No	Boarding, departing, wheelchair assistance	CDL (Airbrakes and Passenger Endorsements)
36. Passion Works	Referrals	Х	Х	X	X
37. Personnel Plus (ACBDD)	Referrals and ticket purchasing	Х	Х	x	x
38. RHDD	Door-to-Door	7 Days per Week	Yes	Boarding, departing, wheelchair assistance	QStraint tie down training, CPR First Aid, Blood Born Pathogen, Crisis Prevention Intervention training, RHDD driver training

Agency Name Mode of Service		Days & Hours of Operation	Provides Medicaid- Eligible Trips (Y/N)	Level of Passenger Assistance Provided	Training Courses Required for Drivers
39. RSVP (COAD)	Volunteer Ride- Share service, door-to-door	Dependent on need	Yes	Boarding, departing	Vehicle operations, customer services / ADA requirements, safety
40. Salvation Army	Door-to-door *Clients Only*	Dependent on need	Νο	х	X
41. The Sech-Kar Company	On-Demand *Clients Only*	M-F 6:30am-4pm	х	x	x
42. The Summit Apartments	Fixed-Route	M-F 7:10am – 9:30pm Fri, Sat 9:30pm – 2:30am	Νο	APT Services	APT Services
43. Trimble School District	Fixed-Route *Students Only*	Dependent on School	Νο	Boarding, departing, wheelchair assistance	CPR, First Aid, Blood Borne Pathogens training
44. United Seniors of Athens County	Door-to-door *Seniors only*	M-F 8am – 4pm	No	Boarding, departing, wheelchair assistance	CPR, First Aid, Passenger assistance training including sensitivity to aging
45. University Commons	Fixed-Route	M,W,F 7:10am-9:30pm Tu, Thurs 7:10am-9:15pm	No	Boarding, departing, wheelchair assistance	Vehicle operations, customer services / ADA requirements, safety
46. University Courtyard Fixed-Route		M-F 7am-6pm	No	APT Services	APT Services

Transportation-related expenses and revenues also differ by organization. State and federal funding are common revenue sources for transportation operators in Athens County. The table below provides a summary of expenses and revenues for public and non-profit transportation programs.

Agency Name	Fare Structure	Donations Accepted (Y/N)	Number of Full- Time & Part-Time Drivers	Number of Full-Time & Part-Time Schedulers/ Dispatchers	Revenue Sources (most recent Fiscal Year)	Total Annual Transportation Expenses
1. Alexander School District	Free for students	N	Х	X	State of Ohio, sales tax	Х
2. Area Agency on Aging	Free for qualifying clients	N	Х	X	Х	Х
3. Athens City- County Health Department	x	N	Х	X	State and federal funding, local levy	x
4. Athens City Schools	Free for students	N	Х	X	State of Ohio, sales tax, local levy	x
5. Athens County Board of Developmental Disabilities	Free for students and qualifying clients	Ν	0-5 Full-time 0-5 Part-time	1	State of Ohio, sales tax, local levy	X
6. Athens County Children Services	Free for qualifying clients	N	0-5	0-5	State of Ohio, local tax levy	Х
7. Athens County Department of Job and Family Services	Free for qualifying clients	N	Х	X	X	Х
8. Athens County Head Start (HAPCAP)	Free for students	N	Х	Х	State and federal funding	Х
9. Athens County Re- Entry (ACDJFS)	Х	Х	Х	Х	Х	Х
10. Athens Go-To Cab	Varies by distance	N	Х	Х	Х	Х
11. Athens-Hocking Mobility Management	Х	Х	Х	Х	Х	Х

Table 3: Transportation-Related Expenses and Revenues

Agency Name	Fare Structure	Donations Accepted (Y/N)	Number of Full- Time & Part-Time Drivers	Number of Full-Time & Part-Time Schedulers/ Dispatchers	Revenue Sources (most recent Fiscal Year)	Total Annual Transportation Expenses
12. Athens on	\$2.00 one-way	N	3 Full-Time	1 Full-Time	ODOT 5311	519,974 (2020)
Demand Transit (HAPCAP)	\$1.00 one-way seniors of individuals with disabilities		7 Part-Time			
13. Athens Public Transit (HAPCAP)	\$1.00 one-way \$.50 one-way seniors of individuals with disabilities	Ν	13 Full-Time 5 Part-Time	1 Full-Time 1 Part-Time	ODOT 5311	1,496,985 (2020)
14. Athens Veterans Association	Free for qualifying veterans	N	RSVP contract service	RSVP contract service	Х	Х
15. Athens Veterans Services	Х	Х	Х	Х	Х	X
16. Athens Village	Х	Х	Х	Х	Х	X
17. Buckeye Hills Regional Council – PASSPORT	Free for qualifying seniors	N	N/A, contract services	N/A, contract services	Х	x
18. Daybreak Transportation Services LLC	Varies by distance	N	0-5 Full-Time 5-10 Part-Time	1	Х	x
19. Echoing Connections	Free for agency clients	N	Х	X	Х	Х
20. Federal Hocking School District	Free for students	N	Х	Х	Х	Х
21. GoBus (HAPCAP)	Varies by distance	N	Contract services	Contract Services	5311(F)	6,081,065 (2020)
22. Good Works	X	Х	Х	Х	Х	
23. GreenCab	Medicaid Only	N	Х	Х	Х	Х
24. HAVAR	Free for qualifying clients	N	Х	Х	Х	X

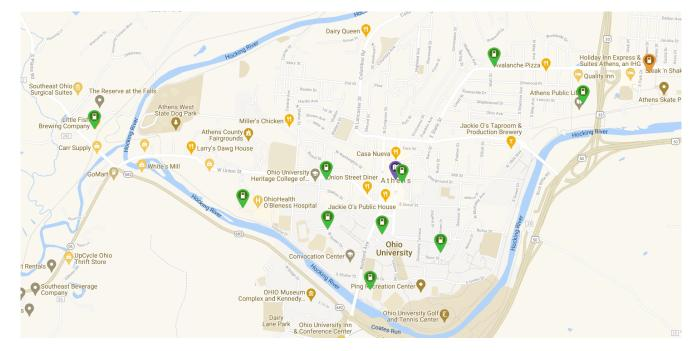
Agency Name	Fare Structure	Donations Accepted (Y/N)	Number of Full- Time & Part-Time Drivers	Number of Full-Time & Part-Time Schedulers/ Dispatchers	Revenue Sources (most recent Fiscal Year)	Total Annual Transportation Expenses
25. Hocking College	Free for students and staff	N	Х	0	Х	X
26. Holzer Hospital (Athens County)	Х	Х	Х	Х	Х	Х
27. Hopewell Health Centers	Free for qualifying clients	N	Х	Х	Х	Х
28. Integrated Services	Х	Х	Х	Х	Х	Х
29. The Laurels of Athens	Free for residents of facility	N	Х	X	Х	Х
30. The Lindley Inn	Free for residents of facility	N	Х	X	Х	Х
31. Lyft	Based on distance and time of ride requested	N	х	X	Х	x
32. My Sister's Place	Х	Х	Х	Х	Х	Х
33. Nelsonville-York School District	Free for students	N	Х	Х	Х	Х
34. OhioHealth O'Bleness	Х	Х	Х	Х	Х	Х
35. Ohio University – CATS	Free for students, faculty and staff	N	16-20	5	Х	Х
35-a. Ohio University – CATCAB	Free for students, faculty, and staff	N	16-20	5	Х	Х
35-b. Ohio University – CATS Late Night	Free for students, faculty, and staff	N	16-20	5	Х	Х
35-c. Ohio University – Charter Services	Dependent on distance traveled	N	16-20	5	Х	Х
36. Passion Works	Х	Х	Х	Х	Х	Х

Agency Name	Fare Structure	Donations Accepted (Y/N)	Number of Full- Time & Part-Time Drivers	Number of Full-Time & Part-Time Schedulers/ Dispatchers	Revenue Sources (most recent Fiscal Year)	Total Annual Transportation Expenses
37. Personnel Plus (ACBDD)	Х	Х	Х	X	Х	Х
38. RHDD	Free for those who qualify	Ν	0-5	0-5	Х	Х
39. RSVP (COAD)	Medicaid Only	Y	Volunteers	Volunteers	Х	Х
40. Salvation Army	Х	Х	Х	Х	Х	Х
41. The Sech-Kar Company	Free for qualifying clients	Ν	Х	X	ACBDD	Х
42. The Summit Apartments	Free for residents	Ν	Contract service, APT	Contract Service, APT	Contract Service, APT	Contract Service, APT
43. Trimble School District	Free for students	Ν	Х	X	State funding	Х
44. United Seniors of Athens County	Free for seniors	Y	0-5	0-5	Athens County Senior Services Levy, Older American Act – Title B3, Buckeye Hills, local grants	X
45. University Commons	Free for students	Ν	Х	Х	Apartments and fees	Х
46. University Courtyard	Free for residents	Ν	Contract Service, APT	Contract Service, APT	Apartments and Fees	Х

The following table provides basic information about transportation options other than the traditional public and human services transportation. Transportation options might include bike share, ride share, intercity, or taxi services, and more.

Transportation Option	Availability	Cost	Usage	Service Area
Athens Go-To Cab	24/7	Varies	Taxi Service	State of Ohio
Book—a-Bike	Varies by library location	Free with library card	Any community member	Athens County
EV Chargers	24/7	Varies per charger	Any community member	Athens County
GoBus (HAPCAP)	7 Days a Week	Varies by distance	Inter-City Bus System	State of Ohio
HockHocking Adena Bikeway	24/7	Free	Any community member	Athens County
Lyft	24/7	Varies by distance and time	Any community member	State of Ohio
Tomcat Trail	24/7	Free	Any Community member	Trimble – Glouster area
Spin Scooters	24/7	Varies by distance traveled	Any community member	City of Athens

Table 4: Alternative/ Active Transportation Options

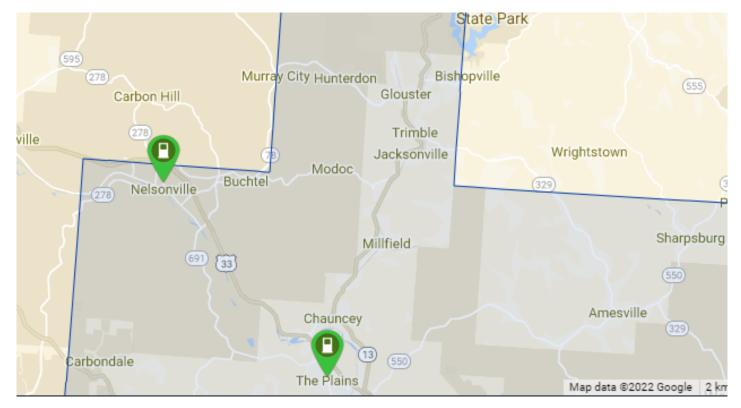


Map 4-a: Map of Current EV Chargers in the City of Athens

Within the City of Athens there are currently 11 EV charging locations offering 26 chargers available for public use:

- Athens City Parking Garage (2 stations, 2 plugs: J-1772)
- Athens City Pool (3 stations, 4 plugs: J-1772, CCS-SAE, CHAdeMO)
- Athens City Public Library (4 stations, 4 plugs: J-1772)
- Little Fish Brewery (1 station, 1 plug: J-1772)
- Ohio University Baker Center Garage (1 station, 1 plug: J-1772)
- Ohio University Human Resources Building (1 station, 1 plug: J-1772)

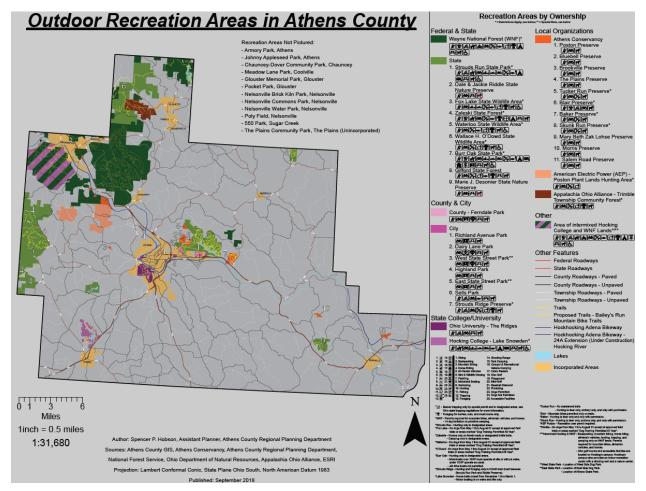
- Ohio University Morton Hall Parking (2 station, 2 plugs: J-1772)
- Ohio University Peden Stadium (2 stations, 2 plugs: J-1772)
- Ohio University Stocker Center (2 stations, 2 plugs: J-1772)
- OhioHealth O'Bleness (3 stations, 6 plugs: J-1772)
- Village Bakery and Café (1 station, 1 plug: J-1772)



Map 4-b: Map of Current EV Chargers in Athens County

Outside of the City of Athens there is currently 2 stations offering 3 chargers located in The Plains and Nelsonville:

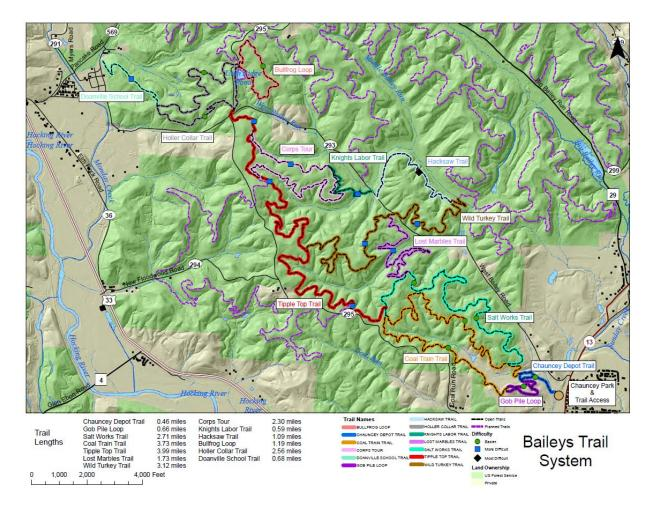
- Stuart's Opera House (Nelsonville, 1 station, 1 plug: J-1772)
- Rural Action (The Plains, 2 stations, 2 plugs: J-1772)



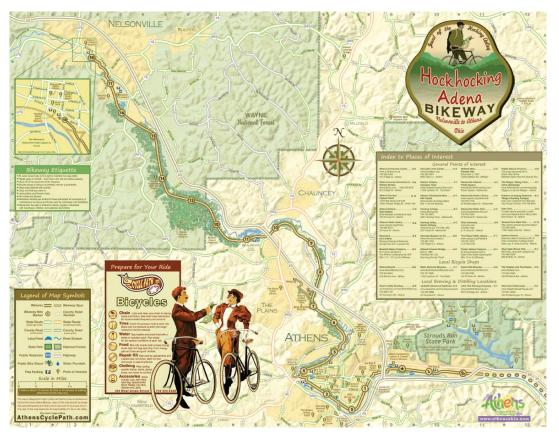
Map 4-c: Map of Outdoor Recreation Areas in Athens County

The public lands in Athens County are utilized by local community members and tourists for a variety of activities including hiking, hunting, mountain biking, trail running, birding, camping, kayaking and canoeing, among several other activities. A majority of the public lands are located in the Northwestern areas of the county.

Map 4-d: Map of Bailey's Trail



In December 2017, Wayne National Forest approved the development of Bailey's Trail System. The development includes plans for an 88-mile single track trail system for mountain bikers, trail runners, and hikers of all skill levels. The system currently has direct community access to Chauncey and Doanville. Future expansion for connection points in Nelsonville and Buchtel are planned.



Map 4-e: Map of HockHocking Adena Bikeway

The HockHocking Adena Bikeway is 22-mile paved bikeway that spans across Athens County and connects Nelsonville to Athens. The bikeway is used by cyclists, runners, and walkers to commute to work, school, and to multiple shopping locations.

Currently there is a spur under construction that will connect the Village of Chauncey and the Bailey's Trail head to the main HockHocking Adena Bikeway.

There are multiple entry points to the bikeway, and connections to public transportation stops and options.

The following table provides basic information about local travel training program options.

Transportation Resource	Availability	Cost	Usage	Service Area
Athens Mobility	M-F	Free	Community Members	The State of Ohio
Management	8am-4pm			
Region 8 Mobility	M-F	Free	Community Members	Region 8 / State of Ohio
Solutions Center	8am-4pm			
HAPCAP Community	M-F	Free	Community Members	Athens, Hocking, and Perry County
Resource Navigator	8am-4pm			

Table 5: Transportation Resources

The following table illustrates the technology used by each transportation provider for scheduling, dispatching, and/or GPS tracking vehicles.

Table 6: Technology

		Do you have an App for		AVL System/
Agency Name	Name of Scheduling Software	Transportation (Y/N)?	Name of Dispatching Software	GPS (Y/N)
1. Alexander School	FMX – for field trips	No	X	Ν
District				
2. Area Agency on Aging	Х	X	X	Х
3. Athens City-County	х	х	x	Y
Health Department	~	~	^	~
4. Athens City Schools	Versatrans	No	X	Х
5. Athens County Board				
of Developmental	Х	N	X	N
Disabilities				
6. Athens County	х	N	x	N
Children Services	^	IN IN	^	N

Agency Name	Name of Scheduling Software	Do you have an App for Transportation (Y/N)?	Name of Dispatching Software	AVL System/ GPS (Y/N)
7. Athens County				
Department of Job and	х	Ν	x	N
Family Services				
8. Athens County Head	Y	N	×	NI
Start (HAPCAP)	X	Ν	X	N
9. Athens County Re-	Х	Х	X	v
Entry (ACDJFS)	X	X	×	Х
10. Athens Go-To Cab	X	Х	X	X
11. Athens-Hocking	Х	X	X	х
Mobility Management	X	X	×	×
12. Athens on Demand	PC Trans	Ν	PC Trans	Yes
Transit (HAPCAP)	PCTrans	IN	PCTrans	res
13. Athens Public	x	Vac DaubleMan	X	N
Transit (HAPCAP)	^	Yes, DoubleMap	^	IN
14. Athens Veterans	x	Ν	x	N
Association	^	N	^	IN
15. Athens Veterans	x	х	x	х
Services	^	^	^	^
16. Athens Village	X	Х	X	X
17. Buckeye Hills				
Regional Council –	x	x	X	X
PASSPORT				
18. Daybreak				
Transportation Services	x	x	X	x
LLC				
19. Echoing Connections	X	N	X	N
20. Federal Hocking	х	Ν	x	N
School District	^	IN	^	
21. GoBus (HAPCAP)	X	Y	X	Y
22. Good Works	X	Х	X	X

Agency Name	Name of Scheduling Software	Do you have an App for Transportation (Y/N)?	Name of Dispatching Software	AVL System/ GPS (Y/N)
23. GreenCab	X	Ν	X	Y
24. HAVAR	X	X	X	N
25. Hocking College	X	Ν	X	N
26. Holzer Hospital	×	X	×	v
(Athens County)	X	X	X	Х
27. Hopewell Health	×	X	×	v
Centers	x	X	X	Х
28. Integrated Services	X	Х	X	х
29. The Laurels of	X	Ν	X	N
Athens	~	IN	^	N
30. The Lindley Inn	X	Ν	X	N
31. Lyft	X	Y	X	Y
32. My Sister's Place	X	Х	X	Х
33. Nelsonville-York	X	Х	x	N
School District	^	^	^	IN
34. OhioHealth	x	Х	x	х
O'Bleness	^	^	^	^
35. Ohio University –	x	Х	x	х
CATS	^	^	^	^
35-a. Ohio University –	x	Х	x	х
CATCAB	^	*	^	^
35-b. Ohio University –	x	X	x	x
CATS Late Night	^	*	^	^
35-c. Ohio University –	x	Х	x	х
Charter Services				
36. Passion Works	X	X	X	х
37. Personnel Plus	x	х	x	х
(ACBDD)	^	^	^	^
38. RHDD	X	Ν	X	N
39. RSVP (COAD)	X	Ν	X	N

Agency Name	Name of Scheduling Software	Do you have an App for Transportation (Y/N)?	Name of Dispatching Software	AVL System/ GPS (Y/N)
40. Salvation Army	X	X	Х	Х
41. The Sech-Kar Company	X	Ν	X	N
42. The Summit Apartments	х	Yes, DoubleMap	x	Yes
43. Trimble School District	х	N	x	Yes
44. United Seniors of Athens County	х	Ν	x	N
45. University Commons	х	N	X	N
46. University Courtyard	Х	Yes, DoubleMap	x	N

IV. Assessment of Community Support for Transit

Lack of transportation has been and continues to be a very significant problem for people living in poverty, particularly for people in rural areas such as Athens County, where there are limited public transportation options. However, Athens County has long recognized the need for transportation services in the region and has a long history of overall support for transportation initiatives.

Recognizing the need for the growth of transportation in the community, Athens County partnered with Hocking Athens Perry Community Action (HAPCAP) and the Ohio Department of Transportation (ODOT) to facilitate the Athens Mobility Management (AMM) project in January of 2010. The Mobility Management Program is a position dedicated to:

- Increasing understanding and awareness of community transportation needs
- Increasing awareness of current community transportation options and programs
- Ensuring that transportation considerations are included in local and regional planning activities
- Increasing local capacity for transportation services
- Assisting individuals with accessing all community transportation options

With the support of the County, Athens City, Athens County Department of Job and Family Services, Athens Children Services, and Athens County Board of Developmental Disabilities, HAPCAP began to manage the project and outlined in motion a plan to achieve the goals of the project in Athens County.

As HAPCAP and the AMM garnished support and formed partnerships with stakeholders, the City of Athens was granted the opportunity to create and host a non-profit inter-city bus system dedicated to connecting rural communities to cities and other parts of the state at affordable rates. The City of Athens chose HAPCAP to manage the project, and in the fall of 2010, GoBus was launched, allowing community members to ride to Columbus or Cincinnati, with stops along the way, for \$10.00 one-way. As the popularity of the GoBus grew, HAPCAP and the AMM continued to conduct outreach, travel training, and transportation meetings in the community. Ohio University formed a partnership with HAPCAP and the GoBus to allow a stop at the Baker Student Center in the heart of the City of Athens for students and community members to use. In 2015 with the success of the GoBus becoming widespread several more routes were added, including service to Cleveland, Wooster, and Van Wert. Since its inception, GoBus ridership has increased exponentially and continues to rise with a current state-wide needs study being conducted in partnership with the ODOT.

With the success of the GoBus program continuing to rise, the City of Athens began to look at their own Athens Public Transit (APT) system, which was operating inadequately with little support or outreach. The City of Athens decided that it was time to overhaul their current fixed-route system and released a Request for a Proposal for a new management organization to run APT. In 2012 the City of Athens chose HAPCAP, and later that year, the wholly renovated APT system was revealed. Since its start in 2012, APT has expanded to serve The Plains and Chauncey,

lengthen hours, provide services to apartment complexes in the area, and partner with Ohio University to create the Bobcat Pass, allowing all students, facility, and staff to ride for free.

That same year the AMM, HAPCAP, and several partnering organizations created a pilot project consisting of a fleet of accessible vans that can travel door-to-door and county-wide at an affordable price. HAPCAP, with its partners, started a pilot project to serve seniors, individuals with disabilities, and low-income individuals. In the fall of 2012, Athens On-Demand Transit (AODT) began to serve the entirety of the county, offering \$2.00 one-way rides anywhere in the county. The need for such a service was quickly proven as AODT has continuously expanded its capacity to accommodate the number of community members in need of such a service. In addition, AODT partnered with Athens County Job and Family Services to provide rides to wheelchair-bound community members and often works with local hospitals and medical facilities.

In summer 2019, HAPCAP, with the support of several community partners, was able to start a pilot project providing fixed-route service to the City of Nelsonville and the Village of Albany to and from the City of Athens. Dubbed "Line 7", the need for this type of service as outlined in the 2018 Athens County Coordinated Plan. Line 7 became part of APT's regular service in 2020.

AODT and APT merged into one system to serve Athens County better in January 2020. With this change, AODT's funding transitioned from 5310 to 5311. In addition, AODT, which originally primarily served individuals with disabilities and the elderly, opened to the general public throughout the county. This merger and expansion evolved from the 2018 Coordinated plan to provide more county-wide service.

As transportation options in Athens County continued to grow, the opportunities for coordinated transportation efforts followed suit. The Athens Mobility Management Program serves as the coordinating force for organizations and individuals. Financial and managerial support for the program has been. Currently, it is provided by the Ohio Department of Transportation, Athens County, Athens City, Athens County Board of Developmental Disabilities, Athens County Children Services, Hocking Athens Perry Community Action, and Athens County Job and Family Services. AMM continues to support transportation and active transportation efforts, conduct outreach and training to individuals and organizations, and advocate for transportation at local meetings, including:

- ATCO Transition Meeting
- Athens Area Stand Down Planning Committee
- Athens City Disabilities Committee
- Athens City Disabilities Committee
- Athens County Complete Streets Formation Committee
- Athens County Coordinated Plan Planning Committee (hosted by the Mobility Manager)
- Athens County Council on Aging
- Athens County Transportation Meetings (hosted by the Mobility Manager)
- Athens Re-Entry Task Force
- Athens Regional Planning Committee

- Athens-Belpre Rail Trail
- Buckeye Hills Transportation Development Committee
- City of Athens Transportation Task Force
- Ohio Action Institute (Member of Athens Area team)
- Ohio Department of Transportation Mobility Managers meeting
- Ohio Public Transportation Association Conferences
- Ohio University Transportation
- Senior Safety Day Planning Committee

Safety

All transportation providers in Athens County are dedicated to ensuring safe transportation for all riders, drivers, and pedestrians. Although different providers require different safety courses for their drivers there are requirements for each provider to ensure safe practices.

Several transportation providers listed in this plan are part of the county-wide emergency response plan.

Vehicles

Survey/Interview participants listed a combined total of 248 vehicles. Approximately 34% of the vehicles are wheelchair accessible. A vehicle utilization table is provided at the end of this chapter (Table 6). Several transportation providers did not provide information for the Vehicle Utilization Form but did provide information regarding the number of vehicles and wheel chair accessible vehicles in their fleets. Those numbers are reflected in the total amount of vehicles listed above and in the remainder of this document.

Provider	Vehicles	Wheel Chair
Alexander School District	37	3
Athens City School District	36	3
Athens County Board of		
Developmental Disabilities	28	23
Athens County Head Start	6	6
Athens Veterans Association	7	0
Echoing Connections	4	4
Federal-Hocking School District	27	2
HAVAR	2	1
Hocking College	85	1
Integrated Services	1	0
Nelsonville-York School District	25	2
Passion Works / Creative		
Foundations	2	2
The Sech-Kar Company	4	3
Trimble School District	17	1
University Commons Apartments	2	0
Total	142	38

All of the transportation providers provide at least 1 wheelchair accessible vehicle, while some organizations have an entire fleet of wheelchair accessible vehicles. Currently, wheelchair accessible vehicles available to the public are only available during certain hours and days. The need

for these vehicles remains high as several providers are running at full capacity and denying ride requests. Numerous organizations purchase services from providers to provide wheelchair accessible transportation to their clients as a contract service.

As vehicles age, they require additional maintenance, may break down more often, and become costlier to operate. Vehicle replacement, based on age and condition, is vital to the overall cost effectiveness of the transportation services provided.

Vehicle Utilization Table

Veh #	Make	Model	Year	Vin #	Capacity	WC Capacity	Days of the Week Vehicle is in Service	Service Hours	Vehicle Condition	Program to which Vehicle is Assigned (if applicable)	Service Area
Athens Coun	ity Job and Family S	ervices									
850YZK	GMC	Savana	2017	1GJZ7NFFXH1206596	15	No	Monday-Friday	8	Great	Transportation	Athens County
515YZG	Honda	CRV	2017	5J6RW2H88HL017421	5	No	Monday-Friday	8	Great	Transportation	Athens County
620YWM	Dodge	Caravan	2016	2C4RDGCG0GR331560	7	No	Monday-Friday	8	Great	Transportation	Athens County
762YPP	Chevrolet	Impala	2014	2G1WA5E30E1138228	5	No	Monday-Friday	8	Great	Transportation	Athens County
529YDZ	Dodge	Caravan	2010	2D4RN4DE4AR282109	7	No	Monday-Friday	8	Great	Transportation	Athens County
Athens Coun	ity Children Services	<u> </u>						L			
OF6939	Chevy	Impala	2008	261WB58K281213659	5	No	5	8	Fair	Transportation	Athens County
GJE1694	Dodge	Caravan	2009	2D8HN4E69R94036	7	No	5	8	Good	Transportation	Athens County
737YMZ	Ford	E350 Van	2010	1FNBE3812ADA45603	12	No	5	8	Good	Transportation	Athens County
769YFZ	Dodge	Ram 2500	2011	3D7LT2ET1GB551514	3	No	5	8	Good	Maintenance	Athens County
782YPP	Chevy	Traverse	2013	1GNKVFED8EJ181690	8	No	5	8	Good	Transportation	Athens County
786YPP	Chevy	Traverse	2013	1GNKVFEDXEJ216357	8	No	5	8	Good	Transportation	Athens County
398YMF	Chevy	Cargo Van	2013	1GCZGTCGXD1107666	2	No	5	8	Good	All	Athens County
Athens Publi	c Transit							<u> </u>			

Veh #	Make	Model	Year	Vin #	Capacity	WC Capacity	Days of the Week Vehicle is in Service	Service Hours	Vehicle Condition	Program to which Vehicle is Assigned (if applicable)	Service Area
221	Gillig	LF 30'	2002	M15GGE181221090518	53 (29/24)	2	Mon-Sat	х	Fair	Athens 5311	38 sq. miles
223	Gillig	LF 30'	2002	M15GGE181021090520	53 (29/24)	2	Mon-Sat	х	Fair	Athens 5311	38 sq. miles
9800	New Flyer	D35 LF	1998	5FYD2SL07WU018189	65 (35/30)	2	Mon-Sat	х	Fair	Athens 5311	38 sq. miles
1100	Ford	Goshen Coach GC II	2011	1FDFE4FS7BDA09927	24 (18/6)	2	Mon-Sat	х	Fair	Athens 5311	38 sq. miles
1300	Ford	Goshen Coach GC II	2013	1FDFE4FS2DDA20661	25 (18/7)	2	Mon-Sat	х	Good	Athens 5311	38 sq. miles
1400	Ford	Goshen Coach GC II	2014	1FDFE4FS4FDA10653	25 (18/7)	2	Mon-Sat	х	Good	Athens 5311	38 sq. miles
1401	Ford	Starcraft Allstar XL	2014	1FDGF5GY5FEA42547	40 (30/10)	2	Mon-Sat	х	Good	Athens 5311	38 sq. miles
1600	Ford	Champion LF	2016	1FDFE4FS5GDC25850	30 (22/8)	2	Mon-Sat	х	Excellent	Athens 5311	38 sq. miles
1601	Ford	Champion LF	2016	1FDFE4FS7GDC25851	30 (22/8)	2	Mon-Sat	х	Excellent	Athens 5311	38 sq. miles
1602	Ford	Champion LF	2016	1FDFE4FS8GDC54937	30 (22/8)	2	Mon-Sat	х	Excellent	Athens 5311	38 sq. miles
1700	Ford	Champion LF	2017	1FTYR2XM6HKA84547	9 (9/0)	2	Mon-Sat	х	New	Athens 5311	38 sq. miles
Athens On-Der	mand Transit										
101	Honda	Odyssey	2002	2HKRL18662H590644	6	0	Monday-Friday	26	Fair	AODT	Athens County
103	Dodge	Grand Caravan	2012	2C4RDGBG5CR398508	5	1	Monday-Friday	32	Fair	AODT	Athens County
104	Dodge	Grand Caravan	2013	2C4RDGBG6DR617493	5	1	Monday-Friday	32	Fair	AODT	Athens County
105	Dodge	Grand Caravan	2013	2C4RDGBG8DR617494	5	1	Monday-Friday	32	Good	AODT	Athens County
106	Dodge	Grand Caravan	2014	2C7WDGBG7ER380116	5	1	Monday-Friday	32	Good	AODT	Athens County
109	Dodge	Grand Caravan	2017	2C7WDGB0HR618327	5	1	Monday-Friday	32	Excellent	AODT	Athens County
Residential Ho	me for the Developm	nentally Disabled (RHDD)	· · · · · · · · · · · · · · · · · · ·							
109	Toyota	Corolla	2011	2T1BU4EE6BC590397	x	N	х	х	x	х	Athens County
4	Ford	E-450	2008	1FD4E45S78DA05491	Х	Y	Х	Х	х	Х	Athens County

Veh #	Make	Model	Year	Vin #	Capacity	WC Capacity	Days of the Week Vehicle is in Service	Service Hours	Vehicle Condition	Program to which Vehicle is Assigned (if applicable)	Service Area
115	Dodge	Grand Caravan	2014	2C4RDGCG8ER155342	х	Y	х	х	Х	x	Athens County
119	Dodge	Caravan 9007	2015	2C4RDGBG2FR749007	х	N	х	х	х	x	Athens County
15	Ford	E350 Bus 8802	2016	1FDEE3FS6GDC18802	х	Y	х	х	Х	x	Athens County
110	Dodge	Grand Caravan	2010	2D4RN4DE9AR497632	х	Y	х	х	Х	x	Athens County
114	Toyota	Rav-4	2012	JTMBF4DVXC5055308	х	N	х	х	х	X	Athens County
124	Dodge	Grand Caravan	2015	2C4RDGBG7FR623256	x	Y	х	х	х	X	Athens County
17	Ford	Goshen Coach 17	2017	1FDEE3FS5HDC47886	x	Y	х	х	х	X	Athens County
Ohio Universit	y	1	1		•			•			
29106	МСІ	J4500	2016	2MG3JM8AXGW067355	56	Y	Varies	Varies	Good	Ohio Transit - Charter Buses	Varies
29109	VanHool	C2045E	2007	YE2CC17B472047263	56	Y	Varies	Varies	Good	Ohio Transit - Charter Buses	Varies
29150	Ford	F650 Starcraft XLT	2017	1FDWFDEXHDB05419	30	Y	Varies	Varies	Excellent	Ohio Transit - Charter Buses	Varies
29346	VanHool	C2045	2003	YE2CC12B132045892	56	Y	Varies	Varies	Good	Ohio Transit - Charter Buses	Varies
29465	Ford	Cutaway E350 Super Duty	2012	1FDEE3FL2CDA13464	15	Y	Varies	Varies	Good	Ohio Transit - Fixed Routes	Varies - Primarily Campus Based
S29893	Ford	E350 Starcraft	2017	1FDEE3FS1HDC34066	15	Y	Varies	Varies	Excellent	Ohio Transit - Fixed Routes	Varies - Primarily Campus Based
		Allstar									
S29894	Ford	E350 Starcraft	2017	1FDEE3FS7HDC33634	15	Y	Varies	Varies	Excellent	Ohio Transit - Fixed Routes	Varies- Primarily Campus Based
		Allstar									

Veh #	Make	Model	Year	Vin #	Capacity	WC Capacity	Days of the Week Vehicle is in Service	Service Hours	Vehicle Condition	Program to which Vehicle is Assigned (if applicable)	Service Area
29387	Ford	E350 Starcraft Cutaway	2014	1FDEE3FL0EDA68918	15	Y	Varies	Varies	Good	Ohio Transit - Fixed Routes	Varies - Primarily Campus Based
29537	Ford	Starcraft E350	2016	1FDEE3FL2GDC16294	15	Y	Varies	Varies	Good	Ohio Transit - Fixed Routes	Varies - Primarily Campus Based
29538	Ford	Starcraft E350	2016	1FDEE3FL5GDC16287	15	Y	Varies	Varies	Good	Ohio Transit - Fixed Routes	Varies - Primarily Campus Based
29544	MV-1	DX ADA Van	2016	57WMD2C68GM100007	4	Y	5	M-F	Good	Ohio Transit - ADA	Campus 2 Miles
29518	MV-1	DX ADA Van	2014	57WMD1A66EM101389	4	Y	5	M-F	Good	Ohio Transit - ADA	Campus 2 Miles
29416	Ford	F350 XL Super Duty	2008	1FBNE31L78DA99751	12	No	Varies	Varies	Good	Ohio Rental Fleet	Varies
29417	Ford	E350 XL Super Duty	2008	1FBNE31L98DA99752	12	No	Varies	Varies	Good	Ohio Rental Fleet	Varies
29420	Chevrolet	Impala LS	2008	2G1WB58KX81313931	5	No	Varies	Varies	Good	Ohio Rental Fleet	Varies
29444	Ford	Econoline E350 Super Duty	2010	1FBNE3BL7ADA54121	12	No	Varies	Varies	Good	Ohio Rental Fleet	Varies
29460	Chevrolet	Cruze LT	2012	1G1PC5SH3C7225927	5	No	Varies	Varies	Good	Ohio Rental Fleet	Varies
29461	Chevrolet	Cruze Lt	2012	1G1PC5SH8C7225907	5	No	Varies	Varies	Good	Ohio Rental Fleet	Varies
29462	Chevrolet	Cruze LT	2012	1G1PC5SH1C7226011	5	No	Varies	Varies	Good	Ohio Rental Fleet	Varies
29463	Chevrolet	Cruze LT	2012	1G1PC5SH7C7226773	5	No	Varies	Varies	Good	Ohio Rental Fleet	Varies
29468	Ford	Econoline E350	2012	1FBNE3BLXCDB17697	12	No	Varies	Varies	Good	Ohio Rental Fleet	Varies
29469	Ford	Econoline E350 Super Duty	2012	1FBNE3BL1CDB17698	12	No	Varies	Varies	Good	Ohio Rental Fleet	Varies
29470	Ford	Econoline E350 Super Duty	2012	1FBNE3BL3CDB17699	12	No	Varies	Varies	Good	Ohio Rental Fleet	Varies
29471	Ford	Econoline E350 Super Duty	2012	1FBNE3BL6CDB17700	12	No	Varies	Varies	Good	Ohio Rental Fleet	Varies

Veh #	Make	Model	Year	Vin #	Capacity	WC Capacity	Days of the Week Vehicle is in Service	Service Hours	Vehicle Condition	Program to which Vehicle is Assigned (if applicable)	Service Area
29472	Ford	Econoline E350 Super Duty	2012	1FBNE3BL8CDB17701	12	No	Varies	Varies	Good	Ohio Rental Fleet	Varies
29473	Ford	Econoline E350 Super Duty	2012	1FBNE3BLXCDB17702	12	No	Varies	Varies	Good	Ohio Rental Fleet	Varies
29476	Ford	Econoline E350 Super Duty	2012	1FBNE3BL5CDB17705	12	No	Varies	Varies	Good	Ohio Rental Fleet	Varies
29477	Ford	Econoline E350 Super Duty	2012	1FBNE3BL7CDB17706	12	No	Varies	Varies	Good	Ohio Rental Fleet	Varies
29479	Ford	Econoline E350 Super Duty	2012	1FBNE3BL0CDB17708	12	No	Varies	Varies	Good	Ohio Rental Fleet	Varies
29484	Chevrolet	G2500	2013	1GAWGPFA2D1145435	12	No	Varies	Varies	Good	Ohio Rental Fleet	Varies
29485	Chevrolet	G2500	2013	1GAWGPFA7D1145043	12	No	Varies	Varies	Good	Ohio Rental Fleet	Varies
29488	Ford	E-150 XL Wagon	2013	1FMNE1BW3DDB14874	8	No	Varies	Varies	Good	Ohio Rental Fleet	Varies
29491	Ford	E-150 XL Wagon	2013	1FMNE1BW1DDB14873	8	No	Varies	Varies	Good	Ohio Rental Fleet	Varies
29492	Ford	E-150 XL Wagon	2013	1FMNE1BWXDDB14872	8	No	Varies	Varies	Good	Ohio Rental Fleet	Varies
29499	Ford	Focus SE	2014	1FADP3F28EL133401	5	No	Varies	Varies	Good	Ohio Rental Fleet	Varies
29500	Ford	Focus SE	2014	1FADP3F2XEL133402	5	No	Varies	Varies	Good	Ohio Rental Fleet	Varies
29502	Honda	Pilot LX	2014	5FNYF4H28EB011559	8	No	Varies	Varies	Good	Ohio Rental Fleet	Varies
29503	Honda	Insight LX	2013	JHMZE2H53DS005156	5	No	Varies	Varies	Good	Ohio Rental Fleet	Varies
29504	Honda	Insight LX	2013	JHMZE2H57DS004351	5	No	Varies	Varies	Good	Ohio Rental Fleet	Varies
29505	Honda	Odyssey LX	2014	5FNRL5H27EB048377	7	No	Varies	Varies	Good	Ohio Rental Fleet	Varies
29506	Honda	Odyssey LX	2014	5FNRL5H29EB002114	7	No	Varies	Varies	Good	Ohio Rental Fleet	Varies
29507	Honda	Pilot LX	2014	5FNYF4H29EB017354	8	No	Varies	Varies	Good	Ohio Rental Fleet	Varies
29508	Honda	Pilot LX	2014	5FNYF4H2XEB011322	8	No	Varies	Varies	Good	Ohio Rental Fleet	Varies

Veh #	Make	Model	Year	Vin #	Capacity	WC Capacity	Days of the Week Vehicle is in Service	Service Hours	Vehicle Condition	Program to which Vehicle is Assigned (if applicable)	Service Area
29509	Honda	Pilot LX	2014	5FNYF4H20EB017338	8	No	Varies	Varies	Good	Ohio Rental Fleet	Varies
29525	Chevrolet	Volt Hybrid	2014	1G1RB6E49EU169720	5	No	Varies	Varies	Good	Ohio Rental Fleet	Varies
29540	Chevrolet	Malibu LS	2016	1G1ZB5ST6GF346401	5	No	Varies	Varies	Good	Ohio Rental Fleet	Varies
29542	Chevrolet	Malibu	2016	1G1ZB5STXGF261142	5	No	Varies	Varies	Good	Ohio Rental Fleet	Varies
29543	Chevrolet	Malibu	2016	1G1ZB5ST8GF268736	5	No	Varies	Varies	Good	Ohio Rental Fleet	Varies
29545	Chevrolet	Malibu	2017	1G1ZB5ST0HF159981	5	No	Varies	Varies	Excellent	Ohio Rental Fleet	Varies
29546	Chevrolet	Malibu	2017	1G1ZB5ST9HF235942	5	No	Varies	Varies	Excellent	Ohio Rental Fleet	Varies
29547	Chevrolet	Malibu	2017	1G1ZB5ST7HF134558	5	No	Varies	Varies	Excellent	Ohio Rental Fleet	Varies
S29753	Chevrolet	Chevy Express G1500	2001	1GCEG15W011244313	2	No	Varies	Varies	Fair	Ohio Rental Fleet	Varies
S29799	GMC	Savana G3500	2006	1GCHG35V161129789	2	No	Varies	Varies	Fair	Ohio Rental Fleet	Varies

Veh #	Make	Model	Year	Vin #	Capacity	WC Capacity	Days of the Week Vehicle is in Service	Service Hours	Vehicle Condition	Program to which Vehicle is Assigned (if applicable)	Service Area
United Seniors											
1	Chevy	Uplander	2005	1GNDV23L45D169384	7	NO	Mon-Fri	3-Aug	Fair	Aging (60+) Programs	ATHENS COUNTY
2	Chevy	Express Van	2008	1GAGG25K681119881	12	NO	Mon-Fri	3-Aug	Good	Aging (60+) Programs	ATHENS COUNTY
3	Dodge	Grand Caravan	2014	2C4RDGCG8ER187031	5	1	Mon-Fri	3-Aug	Excellent	Aging (60+) Programs	ATHENS COUNTY

Summary of Existing Resources

An overall summary of existing resources and an inventory of current services allows better insight into opportunities to coordinate services and the transportation gaps currently in the county.

Athens County has several public and private transportation providers. Multiple providers provide services to clients who qualify under certain criteria or are associated with the organization and its services. Other providers are open to the public and available with no requirements.

The summary of existing resources illustrates gaps in services in the county including:

- Little availability of public and accessible services on the weekends and during the early morning and evening hours during the week.
- Limited county-wide affordable services.
- A lack of services that operate outside of Athens County.
- Limited education and awareness regarding services provided throughout Athens County.
- A small number of non-emergency medical transportation providers open to the public.
- A need for coordination of efforts, especially with wheelchair accessible vehicles.
- Limited strategies enabling transportation to evolve with developing technologies.

V. Assessment of Transportation Needs and Gaps

Express survey in an effort to better understand Athens County's needs, the planning committee examined research and data, as well as solicited input from the community in an effort to gather information about needs and gaps in transportation services.

The demographic and socio-economic conditions of the study area are discussed in the Demographics Chapter of this plan. The following overview is an evaluation of the gaps in service based upon geographic data as well as from the perspective of the targeted populations, transportation providers, and the general public.

Athens County coordinated a variety of stakeholders in the area in an attempt to solicit input and request participation from any organization that could potentially be impacted by the coordinated transportation planning process. More information on how the lead agency engaged stakeholder and the general public is available upon request.

The following methods were used to assess transportation needs and gaps

- Assessment of population data and demographics
- Evaluation of existing services including service reduction and service growth
- In 2021, a total of 5 virtual meetings were held with city and county stakeholders
- Analyzed trip requests made to mobility management program
- Release of seven (7) transportation surveys to the county focused on:
 - o General public
 - o Seniors
 - o Individuals with Disabilities
 - Transportation Providers

- o Social Service Providers / Non-Profits
- o Businesses
- Express

*Due to COVID-19 Pandemic and the hire date of the Mobility Coordinator, surveys did not get distributed as widely this year for data collection. The Mobility Coordinator reached out to stakeholders individually, via email and phone to gather information to provide current updates.

Local Demographic and Socio-Economic Data

Data for each target population group were aggregated by Census Block Group for transportation analysis. The demographic and socio-economic data is valuable because a comparison of where the highest and lowest densities individuals who are most likely to need transportation live. This information can then be compared to the locations of (1) major trip generators, and (2) available transportation services.

The following exhibit illustrates the areas where the number of older adults (age 65 and older) is at or above the national average.

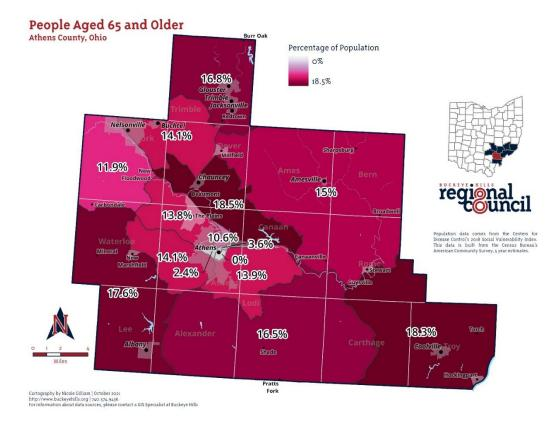


Exhibit 1: Map of Population Density of Individuals Age 65 and Older

The exhibit below indicates the areas where the number of zero vehicle households is above the national average. The absence of a vehicle in the household is often an indication of the need for transportation services.

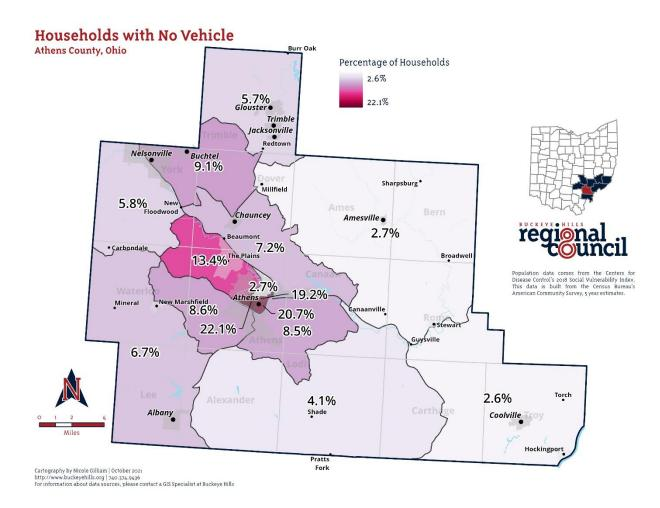
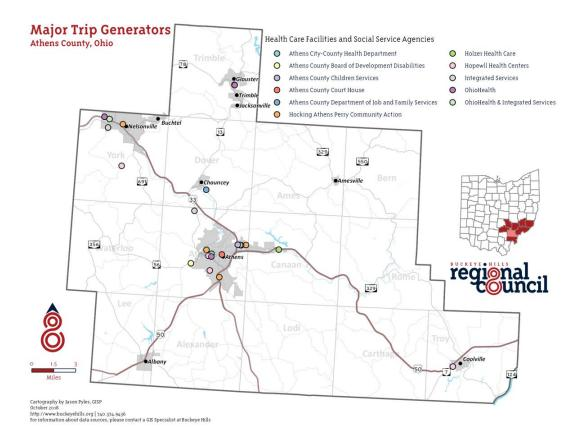


Exhibit 2: Map of Density of Zero Vehicle Households

The next exhibit illustrates the location of the top destinations for the existing transportation providers as well as major trip generators for anyone in the area, including those who drive a personal vehicle.

Exhibit 3: Map of Major Trip Generators



Major healthcare facilities including hospitals, mental health facilities, and urgent care branches include:

- OhioHealth
- Hopewell Health Centers
- OhioHealth & Integrated Services (Mary Hill Center)
- Integrated Services for Behavioral Health
- Athens City-County Health Department
- Holzer Health Care

Major social services agencies in the county include:

- Athens City-County Health Department
- Athens County Board of Developmental Disabilities
- Athens County Children Services
- Athens County Court House

- Athens County Department of Job and Family Services
- Hocking Athens Perry Community Action
- Integrated Services

Analysis of Demographic Data

The density of individuals age 65 and older is concentrated in the rural areas of the County, markedly along the 33 corridor between Athens City and Nelsonville and in the Southeastern area of the County, surrounding Coolville. These areas have the least amount of affordable transportation options available to them. Most seniors in Athens County reside outside of the city limits in areas further away from medical care facilities and senior services.

A high percentage of no vehicle households are within the Athens City limits as well as the 33 corridor between Athens City and Nelsonville, as seen in Exhibit 2, revealing a population in need of transportation services or programs.

Major trip generators are located mostly in Athens City and Nelsonville. The rural areas of the county need to travel to these cities in order to gain access to job opportunities, medical facilities, food access, and educational institutions.

Based on the demographic data above, it is crucial that affordable transportation options are available for community members residing in the rural areas of the county, especially seniors and no vehicle households, in order to connect them to a variety of services available elsewhere in the county.

General Public and Stakeholder Meetings/Focus Groups

Normally Public meetings are held to gather data and information but due to the COVID-19 Pandemic and hire date of the Mobility Manager, in person meetings to update the Coordinated Plan were unable to be held. The current Mobility Manager, who was hired mid-December did reach out to stakeholders and health and human service agencies via email and phone to discuss and receive current information needed to update the Coordinated Plan and any goals or strategies that needed added or had been achieved.

A planning meeting was held virtually where the Hocking Athens Perry Community Action and the Athens-Hocking County Mobility Management Program presented highlights of historical coordinated transportation in the Athens County, and discussed the activities since the last Coordinated Public Transit Human Services Transportation Plan that have helped to address some of the unmet transportation needs and gaps in services for the area.

The planning committee were asked to review the gaps in transportation services and needs from the previous plan/or update and identify any gaps that were no longer valid and any new needs/gaps, which the facilitator deleted/added to/from a list. The focus of the discussion was transportation for older adults, individuals with disabilities, and people with low incomes. However, several topics discussed also impact mobility options for the general public.

After the changes to the needs/gaps list were completed and new needs/gaps were added, each participant was asked to rank the needs/gaps as a high, medium, or low priority or that the remaining gap/need should be deleted.

Participants discussed more than 10 mobility issues to achieve, preserve, avoid, or eliminate through coordination during the meeting[s]. Coordinated transportation stakeholders will consider these unmet needs when developing transportation goals and strategies, and grant applications. The exhibit at the end of this section provides a summary of the unmet mobility needs discussed during the meeting as well as the needs identified by the survey results.

Surveys

The following survey summary includes the information gained from the following surveys that were performed. 157 surveys were completed. Total surveys completed are as follows:

- General Public: 94
- Individuals age 60+: 36
- Individuals with Disabilities: 8
- Non-Profit / Social Services: 4
- Transportation Providers: 10
- Business: 3
- Express: 2

Lower than anticipated responses, as a result of COVID-19 protocols, has been attributed to the inability to host roundtable events throughout the county, lack of reliable internet for many areas of the county, and the closure or reduction of hours for many providers (specifically senior centers and services provided to individuals with disabilities.)

All questions allowed respondents to mark multiple answers or no answer at all in order to capture a more complete response. Because of this some percentages and numbers may not match the total number of respondents. Copies of the surveys can be requested by reaching out to the Athens-Hocking Mobility Coordinator, Bryan Hinkle, at <u>bryan.hinkle@hapcap.org</u>.

Athens County Transportation Survey for the General Public

Age		Percent
0-20	6	6.2%
21-40	44	46.8%
41-64	38	40.4%
65+	6	6.4%

Table 1 illustrates that the survey captured responses from all age groups.

Table 2: Self-Identified Respondents

Self-Identified		Percent
Disabled	8	8.7%
Low-Income	27	29.3%
Elderly (60+)	11	12%
None of the Above	55	59.8%

Table 2 illustrates that the general public, low-income, elderly, and disabled individuals participated.

Table 3: Number of Individuals in the Household

Number of People				
in Household Percent				
13	14%			
32	34.4%			
16	17.2 %			
18	19.4%			
12	12.9%			
2	2%			
	13 32 16 18 12			

Table 3 shows that most respondents' live households with two to four members.

Table 4: Residence Locations of Respondents

Residence	Percent		
Athens City	40	44.9%	
Nelsonville	4	4.5%	
The Plains	5	5.6%	
Glouster	15	16.9%	
Albany	2	2.3%	
Millfield	5	5.6%	
Amesville	4	4.5 %	
Trimble	4	4.5%	
Buchtel	1	1.1%	
Jacksonville	2	2.3%	

*Other areas identified are located outside of city or village limits or outside the County.

Table 4 demonstrates the survey captured responses from multiple areas of the county.

Table 5: Location of Survey Respondents' Place of Employment

Work Location		Percent
0-5 miles	34	36.6%
6-10 miles	12	12.9%
11-20 miles	14	15.1%
21-30 miles	10	10.8%
30+ miles	3	3.2%
I am not currently employed	14	15.1%
Work from home	6	6.5%

Table 5 identifies a large number of respondents' who are currently employed live with20 miles of their work location.

Table 6: Location of Survey Respondents' Destinations

Destinations	I	Percent
To shopping / grocery store	85	92.4%
To medical facilities	73	79.4%
To work	70	76.1%
To visit family and friends	60	65.2%
Destination outside of Athens County	50	54.4%
To school/class	20	21.7%
To social service agency	16	17.4%
To Court / legal services	9	9.8%
To food pantries	8	8.7%

*Other responses included church, recreational activities such as hiking trails or parks, and children's sporting events.

Table 6 identifies popular destinations as grocery shopping, doctors' appointments, and destinations located in Athens City. People appear to be traveling more so that they can visit their friends and family.

Table 7: Mode of Transportation

Mode of Transportation		Percent
I drive my own car	75	80.7%
l walk	44	47.3%
I ride with a family member	40	43.0%
I ride my bicycle	31	33.3%

I ride with a friend	31	33.3%
I use public transit	25	26.9%
I use a ride hail service (Lyft or Uber)	9	9.7%
I use an electric scooter	4	4.3%
I call a social service provider	2	2.2%
l use a taxi	2	2.2%

*Other response included skateboard as mode of transportation

Table 7 shows a wide-range of transportation options used by individuals including driving their own car, walking, or riding with a family member or friend.

Table 8: Statements that Have Been True for Respondents in the Year

Statement	l	Percent
My vehicle is broken down	15	35.7%
I can't afford to use a taxi or ride share	15	35.7%
I do not have a vehicle	14	33.3%
I can't afford gasoline	13	30.9%
My vehicle is not reliable	9	21.4%
I do not have a driver's license	8	19.1%
I can't afford car insurance	6	14.3%
I do not have car insurance	4	9.5%
My driver's license is suspended	3	7.1%
I can't afford to renew my		
license/registration	3	7.1%

Table 8 identifies several transportation barriers related to unreliable personal vehicles and the financial hardship of owning and operating a personal vehicle.

Table 9: Key Insights

The comments left by participants to the question: 'What Improvements should be made to the current transportation services in Athens County?" The most frequent responses were:

- Expansion of service area to a County-wide service, especially to Glouster/Trimble Township.
- Extension of public transportation hours for commuters (earlier / later and weekend services)
- More capacity of current services
- Outreach and education about current transportation services available

Notable Comments

"Routes to surrounding villages."

"Longer hours More frequent stops on each route (more buses driving) cheaper fares, \$1 for every leg of a trip??"

"More hours more stops more buses."

"Saturday operation."

"Bike path extended to Glouster."

"Please make it possible to get to Glouster. Those of us who need HAPCAP are at our wits end."

"Need better explanation/display of routes and times."

"Expanded services."

"More locations with stops."

"More weekend options for students without cars..."

"More frequent stops...earlier/later options...better marked bus stops."

"Evening hours."

"I love line 7, but it's been more inconvenient to use since it now only runs every other hour. I also wish there was a bus to Glouster.."

"More rural routes."

"Farther range."

"Advertise more."

"Access to Glouster, Millfield area (Trimble etc)"

"New routes, cheaper fare for people who aren't getting public assistance."

"Routes to Glouster."

"Adding an hour or two to the early morning and evening bus routes, specifically the Plains."

"Longer hours, more days, more frequent, new routes, monthly passes."

"New routes outside the city of Athens."

"Better at letting riders know when they are not running."

"Operating on Sunday."

"Late night hours"

"Sunday services."

"Better bus stops with shelters and benches at all locations...better signage."

Table 10: Key Insights 2

The comments left by participants to the question: 'What improvements should be made to the local infrastructure in Athens County?

" The most frequent responses were:

- Improvement of existing sidewalks and expansion of sidewalk access
- Expand bikes paths throughout the county
- More accessibility to EV chargers and alternative transportation options
- Increase bike lanes in city and rural parts of the county

Notable Comments

"Sidewalks in neighborhoods." "Bike lanes, paths." "More transportation options."

"More bike lanes; bike access to retail spaces; navigating parking lots is dangerous for bikers."

"Rural bicycle signage, education and possibly lanes. More rail to trails."

"Bike path extended to Glouster."

"Dedicated bike lanes, additional bike path spurs to common destinations."

"Bike lanes."

"It's a pipe dream, but how about a light rail/commuter rail? The line already is run."

"More sidewalks and EV chargers."

"Better upkeep of sidewalks."

"More bike lanes, sidewalks, bike paths for people to run."

"More sidewalk improvements..."

"EV charger, better sidewalks."

"Bike paths from Glouster down to the Adena-HockHocking bikeway (along 13) Second priority would be a bike path / lanes on 550 Amesville to Athens."

"More sidewalks and bike lanes. Bikes are not supposed to ride on sidewalks uptown but I feel unsafe as a bicyclist on uptown streets especially Court St."

"EV Chargers!"

"More sidewalks and crosswalks, especially along high-speed routes such as SR 682 and SR 56."

"More EV chargers, incentivizing people to use cars less."

" I would love to be able to get to the bike path from Millfield."

"Improved sidewalks, swept bike lanes, more bike lanes, more EV chargers."

"More bike lanes-- the bike path makes it really easy to get most places in town"

"More and improved sidewalks. Bike lanes"

"More miles of paved bike path connected to "main vein" - the Hock-Hocking Adena Bikeway."

Final Insights and Analysis of Data: General Population Survey

Athens County is ranked as the poorest County in the state. Low-income individuals lacking transportation options have no access to jobs, social services, medical facilities, and educational institutions. A large number of respondents are currently not employed, in part due to little or no access to affordable transportation options connecting rural areas to the major trip generators in the city of Athens and the city of Nelsonville.

Financial hardships also serve as a barrier for community members to access a variety of transportation options available to them due to their inability to pay for services.

Community members who wish to use services to commute to work or school are unable to because they:

- Live or work outside of the service area.
- Cannot afford to pay for services every day.
- The services do not run early enough, late enough, or on the weekends.

Many community members are unaware of:

- The services available in their area.
- How to utilize these services.

Respondents who can utilize services do not because:

- The timeframes are inconvenient.
- The services do not run early enough, late enough, or on the weekends.
- The services are running at full capacity and cannot accommodate them.

Strategies and Goals

- Extension of services hours to run earlier and later.
- Expansion of service days to include Saturday and Sunday.
- Additional capacity for door-to-door accessible van services.
- Expansion of service areas to a county-wide area, especially fixed-route systems.
- Lower or free fares.
- Outreach of services.
- More frequency of service with fixed-route systems.
- Travel training to individuals, organizations, and businesses.
- Expansion of EV charging stations
- Expansion of non-vehicular infrastructure

Athens County Transportation Survey for Individuals Age 60+

Table 11: Age of Senior Respondents'

Age		Percent
60-70	15	41.7%
70-80	10	27.8%
80-90	9	25.0%
90-100	2	5.6%
100+	0	0.0%

Table 11 illustrates that the survey captured responses from Seniors of varying ages.

Table 12: Number of Individuals in Senior Respondents' Households

Household		Percent
1	13	36.1%
2	20	55.6 %
3	2	5.6%
4	1	2.8%
5	0	0.0%

I live in assisted living	0	0.0%
---------------------------	---	------

Table 12 illustrates a majority of senior respondents live alone or in a two-person household.

Table 13: Location of respondents' residence

Residence	Percent	
Athens City	11	34.4%
Nelsonville	5	18.8%
The Plains	3	9.4%
Chauncey	2	6.3%
Coolville	2	6.3%
New Marshfield	2	6.3%
Albany	1	3.1%
Other	6	18.8%

Table 13 illustrates that the survey captured responses from various areas in the County.

Table 14: Destination of Senior Respondents'

Destinations	Percent	
To shopping / grocery store	23	82.1%
To medical / dental		
appointments	22	78.6%
To visit family and friends	14	50.0%
Outside of Athens County	13	46.4%
To work	3	10.7%
To court/legal services	3	10.7%
To social service agencies	3	10.7%
To food pantries	3	10.7%
To senior centers	3	10.7%
To child care	1	3.6%
Other	6	21.4%

*Other responses include 'I do not drive' and 'religious services'.

Table 14 indicates that the most common destinations for Seniors are shopping / grocery stores, medical and dental appointments, traveling outside of Athens County, and visiting with family and friends.

Table 15: Senior respondents' mode of transportation

Mode of Transportation		Percent
I drive my own car	22	62.9%

I call a family member	17	48.6%
I call a friend for a ride	9	25.7%
l walk	7	20.0%
I call a social service provider	4	11.4%
I ride my bicycle	2	5.7%
I use public transportation	1	2.9%
I use a taxi service	1	2.9%

Table 15 identifies driving my own car, relying on family and friends for transportation and walking as the most frequently selected modes of transportation among seniors.

Table 16: Circumstances Under Which Respondents' Prefer not to Drive

Circumstances		Percent
At night time	14	45.2%
To a medical		
appointment/not feeling		
well	14	45.2%
Outside Athens County	13	41.9%
On high-speed roadways	13	41.9%
l do not drive	10	32.2%
Unfamiliar areas	8	25.8%
Other	2	6.5%

Table 16 demonstrates circumstances under which seniors will not drive, the most common being at night time, to medical appointments when not feeling well, to areas outside of Athens County, and on high-speed roads.

Table 17: Reasons why respondents are currently unable to drive:

Unable to Drive		Percent
I do not have a license	7	50.0%
I do not have a vehicle	5	35.7%
I can't afford car insurance	4	28.6%
It's unsafe	3	21.4%
I'm temporarily disabled	3	21.4%
My license is suspended	1	7.1%
I can't afford gasoline	1	7.1%
Other	2	14.3%

Table 17 illustrates reasons why some seniors are unable to drive, the most frequent being I do not have a license, I do not have a vehicle, and I can't afford car insurance.

Table 18: Key insights 1

Comments left by respondents to the question, 'What improvements could be made to the transportation options available to individuals ages 60 or more in Athens County?' The most frequent suggestions were:

- Expansion of services
- More information available to seniors about transportation options
- Extension of weekend hours, especially on Sunday
- Less expensive transportation options

Notable Comments

"Longer hours."

"Don't know."

"Information."

"New routes. I'm in Guysville and would love to have regularly scheduled, reliable transportation to shopping, medical appointments, auto repair shops, hair appointments..."

"More consideration of people who don't qualify for Medicaid, SNAP, PIP, HEAP and any other acronym you can think of. You know, people who work."

"Longer hours, more days of operation, cheaper fares, door-to-door for seniors (because I cannot walk to the bus stop--too far away)."

"...For transportation to Columbus and other cities for medical visits and treatment."

"Only go to doctor"

Table 19: Key Insights 2

Comments left by respondents to the question, 'What improvements should be made to the local infrastructure in Athens County?'. The most frequents answers were:

- Improvement and expansion of sidewalks
- Increased awareness and information regarding available services
- Expansion of services throughout the county

Notable Comments

"More sidewalks." "Sidewalks outside of the city but in the county. Feeling safer walking on the bike path...some bicyclists appear to be racing (even when by themselves)." "Streets and sidewalks need fixed, not added."

"More sidewalks, level sidewalks, fill potholes..."

"Improve sidewalks, in particular where the sidewalk has been lifted by the roots of trees.."

"Electric scooters."

"It's hard to get somewhere to take a wheelchair person."
"Some help for those of us outside the city."
"More frequent public transportation"
"Perhaps a on-call center for a person who needs a ride. All of the possibilities and criteria are
confusing."
"Unknown."

Final Insights and Analysis of Data: Individuals Age 60+

Individuals ages 60 and over are unaware of current transportation options available and how to utilize them. Because most seniors rely on caretakers and family and friends for transportation those individuals may also be unaware of current services and senior discounts related to transportation.

A majority of seniors live alone and on a fixed income. They cannot afford transportation services available to them even if they are aware of the services in their area. This limits their trips to the availability of friends or family to take them to their destinations as well as constitutes when appointments can be made. Improvement of sidewalks and roadways were noted by senior respondents.

Senior respondents living outside of service areas are unable to utilize transportation services and would like to see an expansion of services. Those who do live in the service areas cannot utilize these services on the weekend because there are few affordable options operating on Saturday and Sunday.

Affordable door-to-door services are currently running at full capacity and seniors who have attempted to utilize these services have been denied and left with less options. They would like to see more capacity with these services to meet the needs of seniors in Athens County.

Strategies and Goals

- Extension of services hours to run earlier and later.
- Expansion of service days to include Saturday and Sunday.
- Additional capacity for door-to-door accessible van services.
- Expansion of service areas to a county-wide area, especially fixed-route systems.
- Lower or free fares.
- Outreach of services to individuals and caretakers.
- Travel training to individuals, senior organizations, and caretakers.
- Improvement of sidewalks and roadways

Athens County Transportation Survey for Individuals with Disabilities

Table 20: Age of Respondents

Age	F	Percent
0-20	0	0.0%
21-40	6	75.0%
41-64	2	25.0%
65+	0	0.0%

Table 20 illustrates that the survey captured responses from Individuals with disabilities of varying ages.

Table 21: Respondents' Residence

Residence		Percent
Athens City	6	75.0%
Chauncey	1	12.5%
Albany	1	12.5%

Table 21 highlights the different locations the respondents' residences' are located.

Table 22: Number of Individuals in Respondents' Household

Household		Percent
1	4	50.0%
2	1	12.5%
3	0	0.0%
4	1	12.5%
5	1	12.5%
6+	1	12.5%

Table 22 illustrates that individuals with disabilities live alone.

Table 23: Respondents' Self-Identified Disability

Disability		Percent
Mobility	3	37.5%
Developmental	2	25.0%
Undisclosed	2	25.0%
Vision	0	0.0%
Muscular Dystrophy	0	0.0%

Table 23 highlights the respondents' self-identified disabilities, mostly developmental and mobility related.

Table 24: Respondents' Destinations

Destinations		Percent
Grocery store	8	100.0%
Medical appointments	6	75.0%

Visit family/friends	6	75.0%
To work	3	37.5%
Outside Athens County	3	37.5%
Other/Social Events	3	37.5%T
To childcare	2	25.0%
To school/class	1	12.5%
To court/legal services	1	12.5%
To social service agencies	1	12.5%
To food pantries	1	12.5%
To Day Hab fab facilities	1	12.5%

Table 24 highlights the respondents' frequent destinations with the most popular being grocery store,medical appointments, and visiting with family/friend.

Table 25: Respondents' Mode of Transportation

Mode of Transportation		Percent
Public Transportation	4	50.0%
I ride with a friend	4	50.0%
l drive my own car	3	37.5%
I ride with a family member	3	37.5%
l walk	2	25.0%
I ride a bicycle	2	25.0%
I use ride-hail service (Lyft or Uber)	2	25.0%
I use door-to-door van services	1	12.5%
l use a taxi	1	12.5 %
I use an electric scooter	1	12.5%
Other	1	12.5%

Table 25 illustrates that individuals with disabilities rely on family, friends, and neighbors for transportation.

Tables 26: Medical Appointments

Medical Appointments	F	Percent
Once a week	0	0.0%
Twice a week	0	0.0%
Once a month	0	0.0%
Twice a month	1	12.5%
Once a year	0	0.0%
Twice a year	6	75%
Other	1	12.5%

*Other respondents' in less than one year but not more than three years.

Table 26a: Missed Medical Appointments Due to Lack of Transportation

Missed Medical Appointments		
Lack of Trans	portation	Percent
Yes	4	50.0%
No	4	50.0%

Tables 26 demonstrate the frequency of medical appointments as one per month with half of the appointments being located outside of Athens County. Table 26a also shows that respondents' have missed medical appointments in the past due to a lack of transportation.

Table 27: Days difficult to Find Transportation Options

Difficult Transit Days	F	Percent
Sunday	4	57.1%
Monday	0	0.0%
Tuesday	0	0.0%
Wednesday	1	14.3%
Thursday	0	0.0%
Friday	2	28.6%
Saturday	2	28.6%

Table 27 illustrates that Friday, Saturday and Sunday are both difficult days for individuals withdisabilities to find transportation options in service.

Table 27a: Difficult times to Find Transportation

Difficult Transit Hours	ŀ	Percent
Early in the morning	1	12.5%
Mid-day (Lunchtime)	1	12.5%
Evening time	5	62.5%
Late night	2	25.0%

*Other respondents included depends on driver, all, and bad weather

Table 27a shows that finding transportation in the evening and late night hours proves most difficult for respondents.

Table 28: Statements on Not Using Public Transportation Options

Transportation Problems		Percent
It doesn't come where I live	3	42.9 %
Service hours/days of operation	3	42.9%
It's unsafe/COVID	3	42.9%
It doesn't go where I want it to	2	28.6%
I don't know how to use it	2	28.6%
I can't afford it	1	14.3%
It's not accessible	1	14.3%
I don't ride public transportation	1	14.3%

Table 28 demonstrates reasons why individuals with disabilities do not utilize public transportation services. The most frequent reasons being it doesn't come where they live, the service hours and days of operation doesn't line up with their schedule, it's unsafe or fear of COVID, transportation doesn't go where they want, not knowing how to use it, and not being able to afford the services.

Table 29: Key Insights

Responses the open questions 'What improvements should be made to the current transportation services in Athens County?"

- Extended and additional hours on the weekend and during evenings
- Improved accessibility equipment
- Increased affordability
- More information regarding available services

Notable Comments

"Make the handicapped ramps faster. Install benches and shelters at all stops..."

"Longer hours on 2, 5, and 6."

"Priority for people with disabilities who aren't able to use other modes of transportation to use AoD." "More vans that pick people up that do not cost a lot. Work with my staff to help them teach me how to use these things so I don't have to have staff with me when all I need is a ride."

"Late night from uptown to west side. And anything there's bad weather from west side to uptown."

Final Insights and Analysis of Data: Individuals with Disabilities

Individuals with disabilities often have no access to affordable transportation services because:

- The service hours do not run early or late enough.
- The service hours do not run on the weekends.
- The services are running at full capacity and cannot accommodate them.
- They live outside of the service area.

Many individuals with disabilities live on a fixed-income and cannot affordable current transportation options available to them. There is a lack of knowledge of programs and the 'Elderly & Disabled' pass offered for them, including that their caretakers could ride with them for free on certain providers.

Respondents require transportation to medical appointments often, at times outside of the County. There currently are few options located inside Athens County they can affordably transfer individuals outside of the County, even for medical reasons. Due to this many respondents have recorded that they have missed medical appointments as a result of a lack of transportation.

Strategies and Goals

- Extension of services hours to run earlier and later.
- Expansion of service days to include Saturday and Sunday.
- Additional capacity for door-to-door accessible van services.
- Expansion of service areas to a county-wide area, especially fixed-route systems.
- Lower or free fares
- Outreach of services to individuals and PSAs
- Creation of affordable transportation services that travel outside of the County, especially for medical services.

Athens County Transportation Survey for Social Services and Non-Profits Table 30: Services Offered by Organization

Services Offered		Percent
Low-Income Services	4	100.0%
Disability Services	4	100.0%
Youth Services	4	100.0%
Social Services	3	75.0%
Children & Family Services	3	75.0%
Senior Services	3	75.0%
Educational Services	3	75.0%
Food Access Services	2	50.0%
Medical Services	1	25.0%
Environmental Services	1	25.0%

Table 30 demonstrates that respondents provide a variety of different services.

Table 31: Location of Organizations

Location	Р	ercent
Athens County Only	1	25.0%
Athens City Only	0	21.9%

A village area in Athens		
County	0	15.6%
Nelsonville City Only	0	12.5%
The State of Ohio	0	3.1%
Multiple Counties in Ohio	3	25.0%

Table 31 illustrates the location of the organizations, with a majority providing services to multiple counties.

Table 32: Consider Transportation a Barrier

TransportationBarrierPercentYes375.0%No00.0%Other:125.0%

Table 32 demonstrates that most respondents consider transportation a barrier to their clients.

Table 33: Transportation for Utilizing Services

Importance of Transportation in

Util	izing Services		Percent
1	Not Important	0	0.0%
2	A little important	1	25.0%
3	Somewhat Important	1	25.0%
4	Important	0	0.0%
5	Extremely Important	2	50.0%

Table 33 demonstrates the importance of transportation for clients to access the services the respondent organizations offer.

Table 34: Providing Transportation

Provide		
Transportation		Percent
Yes	3	75.0%
No	1	25.05

Table 34 illustrates the organizations either provide their own transportation for clients who qualify or coordinate with local transportation providers to provide services.

Table 35: Pay for Client Transportation

Pay for		
Transportation		Percent
Ye	2	50.0%
No	2	50.%%

Table 35 illustrates that organizations are paying for their client's transportation services.

Table 36: Clients Missed Appointments

Missed		
Appointments		Percent
Yes	4	100.0%
No	0	0.0%

Table 36 shows organizations have had clients miss appointments due strictly to a lack of transportation.

Table 37: Client Dropped from Program / Assistance

Clients Dropped due to	а	
Lack of Transportation		Percent
Yes	1	25.0%
No	2	50.0%
Other:	2	50.0%

Table 37 shows that clients have been dropped from services due to missed appointments based on a lack of transportation.

Table 38: Key Insights

The respondents answered to the question: 'What could be done to improve transportation options for community members utilizing your services?'

The most frequent answers were:

- Expansion of services to County-wide service areas
- Later, earlier, and weekend hours for commuting purposes.
- Free or lowered fares

Notable Comments:

"Free fares or discounted bus passes would be very helpful. Many of our clients are youth who have experienced homelessness or have significant mental health concerns where using public transportation can be difficult, not only due to cost but also due to an inability to navigate multiple bus routes, etc. Extended transportation to other communities within Athens County would also be helpful."

"More days of service and services that can cross county lines (and not just for medical apts)." "Free fares, more access for rural residents."

"Free fares"

Final Insights and Analysis of Data: Social Services / Non-Profit Survey

Clients tend to live in rural areas of the County where little affordable transportation options are offered. Many are unaware of the services available to them or how to utilize them. Due to the lack of affordable transportation options to the rural areas of the County, it greatly effects individuals' access to social service agencies and assistance.

Many clients can't utilize public transportation because the hours of service do not run late enough, early enough, or on the weekend to be used for commuting or job access. This is especially true for second shift employees.

Clients utilizing social services often do not have the financial means to utilize private or public transportation. Programs that support gas vouchers or free and reduced fares for low-income individuals would be beneficial to clients and organizations that require clients to attend appointments to continue utilizing assistance.

Organizations' employees are unaware of transportation services to direct clients to or don't know how to utilize services.

Coordination and partnerships to provide transportation to clients is present but with room to grow and expand. Several agencies provide their own transportation while some work with transportation providers throughout the county to fill the gaps for their clients.

Athens County Transportation Survey for Transportation Providers

Table 39: Transportation Service Type

Service Type		Percent
Door-to-Door Van (accessible)	4	40.0%
Door-to-Door Van (non-		
accessible)	3	30.0%
Fixed Route	5	50.0%
NEMT in Athens County	4	40.0%

NEMT outside Athens County	4	40.0%
Other	5	50.0%

Table 39 demonstrates that respondents provide a variety of transportation services provided in Athens County.

Table 40: Barriers to Service

Barriers to Service		Percent
Cost	6	85.7%
Maintenance	3	42.9%
Vehicle Size	3	42.9%
Fuel Use	1	14.3%
Training Drivers	1	14.3%
Vehicle Storage	0	0.0%
Other	0	0.0%

Table 40 illustrates the different barriers to service that transportation providers face. The most common barriers are cost, maintenance, and vehicle size.

Table 41: Interest in EV

Interest in EV		Percent
Yes	3	33.3%
No	1	11.1%
Unsure	5	55.5%
Other	0	0.0%

Table 41 demonstrates how interested transportation providers are in EV. Most respondents appear to be unsure.

Barriers to EV		Percent
Cost	7	87.5%
Charger Location	6	75.0%
Distance Traveled	6	75.0%
Maintenance	4	50.0%
Vehicle Storage	3	37.5%
Size/Passenger		
Capacity	2	25.0%
Other	1	12.5%

Table 42 demonstrates the EV barriers that respondents have identified. The main barriers include cost, charger location, and how far can the EV vehicle travel.

Table 43: Days of Operations

Days of Operations		Percent
Monday	8	89.9%
Tuesday	8	89.9%
Wednesday	8	89.9%
Thursday	8	89.9%
Friday	8	89.9%
Saturday	6	66.7%
Sunday	5	55.6%
Other	2	22.2%

*Other respondents included 'on-call' and '24-7'

Table 43 illustrates the majority of respondents operate Monday through Friday.

Service Area		Percent
Travel Outside		
Athens County	7	77.8%
Athens City	6	66.7%
Athens County (all)	6	66.7%
In Ohio	6	66.7%
Athens County		
(some)	4	44.4%
Other	4	44.4%

Table 44 shows that areas that respondents service. Transportations providers offer services throughout Athens County and within the State of Ohio.

Table 45: Eligibility Requirements

Eligibility Requirements		Percent
A senior	1	12.5%
Have Medicaid	2	25.0%
Disability	2	25.0%
Low-Income	0	0.0%
Program Participant	1	12.5%
Other	5	62.5%

*Other respondents include: OU faculty/student, contract/private pay, Veterans

Table 45 illustrated the eligibility requirements respondents have for riders.

Table 46 Provide Medical Transportation

Medical Transportation		Percent
Yes	2	22.2%
No	7	77.8%
Other	0	0.0%

Table 46 show the number of transportation providers that offer medical transportation.

Table 47: Reasons for Rider Denials

Rider Denial Reason		Percent
Not eligible for services	5	62.5%
Time/Day requested not available	4	50%
Outside service area	2	25.0%
Outside day/hours of service	2	25.0%
Do not have accessible vehicle	1	12.5%
Rider can't afford service	0	0.0%
Other	2	25.0%

Table 47 illustrated the reason respondents have to deny ridership. Of those who responded, not being eligible for services is the main reason for denial.

Table 48: Key Insights

The respondents answered to the question: "What issues or barriers does your company face when trying to provide transportation to folks in Athens County?" The most common responses were:

- Driver Shortage
- Rising Costs

• Coordination of services

Notable Comments:

"Driver shortages."

"We have a staff shortage to provide certain shifts."

"Right now it seems to be the system that ACJFS put into place with this grant that all calls go through them first. It makes it hard when these clients are calling 6-10 times to only to get the voice mail. So that leaves that client concerned wondering if they are going to have a ride for their medical appointment the following day!! Such a crazy way to deal with this and poor customer service to top it off."

"Staffing concerns and funding to support additional drivers."

"WE ARE BASED OUT OF COOLVILLE AND OUR DRIVERS WAIT WITH THEIR CLIENTS. THIS RESULTS IN OUR RATES BEING HIGHER TO COVER COST OF TRAVEL TO ATHENS AND DRIVERS' WAGES WHILE THEY WAIT WITH CLIIENTS."

Table 49: Key Insights 2

The respondents answered to the question: "What are some suggestions or needs that your agency has regarding providing transportation to folks in Athens County? What would help your agency provide more or better transportation options to community members?" The most common responses were:

- Increase funding
- Coordination of services between providers
- Education and awareness of transportation options

Notable Comments:

"Coordinating efforts with other providers, we have made headway but stronger communication will help. Substantial funding to increase availability."

"More funding to transport those client's that fall through the cracks, not eligible for current programs we serve."

"I would like to work closer in creating more opportunities and education for low income individuals the ability to ride our intercity service. Overall Athens does a great job with the bi monthly meeting to share ideas and create seamless travel around Athens."

"More service."

"If APT could potentially have an on-call system early in the AM or PM to align with some of our clients work schedules. I understand this would be a hard task - but not all of our clients work during typical business hours."

"An increase in Medicaid reimbursement, which you folks don't decide (: Right now, Medicaid reimbursement does not make it profitable for us. That is why we don't bill Medicaid at this time."

Final Insights and Analysis of Data: Transportation Providers

Transportation providers in Athens County offer a wide array of services both in and out of the county. Most services appear to be provided to a targeted population that must meet certain eligibility criteria. The majority of services are available Monday through Friday from 8:00am to 4:30pm. Driver shortage and funding are major barriers identified by transportation providers.

Many respondents stated they were unsure of expanding to EV services. Cost, maintenance, charger location, and distance EV vehicles can travel were all mentioned as areas of concern. More education and information about EV services would be beneficial to transportation providers.

Coordination to provide transportation to riders does occur but there is room for improvement. Continuing the bi-monthly meets will help facilitate conversations with providers throughout Athens County.

Strategies and Goals:

- Expand services out of county
- Improved coordination of services
- Exploration of EV options
- Exploration of funding resources
- Recruitment of additional drivers

Athens County Transportation Survey for Businesses

Table 50: Business Sector

Business Sector		Percent
Restaurant	0	0.0%
Manufacturing	0	0.0%
Laboratory	0	0.0%
Retail	0	0.0%
Medical	0	0.0%
Home Improvement	0	0.0%
Technology	0	0.0%
Research	0	0.0%
Financial	0	0.0%

Real Estate	0	0.0%
Other	3	100.0%

*Other respondents represented the hospitality, higher education, and non-profit business sectors

Table 50 demonstrates that respondents provide a variety of business sectors surveyed.

Table 51: Location of Organizations

Location		Percent
Athens City	2	66.7%
Nelsonville City	1	33.3%
The Plains	0	0.0%
Chauncey	0	0.0%
Glouster	0	0.0%
Other	0	0.0%

Table 51 illustrates the location of businesses who responded. The table shows that businesses within Athens and Nelsonville city replied.

Table 52: Driver License Required for Employment

Require Driver

License		Percent
Yes	1	33.3%
No	1	33.3%
Certain positions	1	33.3%
Prefer not to disclose	0	0.0%

Table 52 demonstrates how respondents require driver license for employment.

Table 53: Need for Reliable Transportation

Need for		
Reliable		
Transportation		Percent
Yes	3	100.0%
No	0	0.0%
Certain positions	0	0.0%
Prefer not to disclose	0	0.0%

Table 53 demonstrates the importance of businesses requirement for employees to have reliable.

Table 54: Employee Let Go Due to Lack of Transportation

Employee Let Go		
due to No		
Transportation		Percent
Yes	1	33.3%
No	1	33.3%
Unsure	1	33.3%

Table 54 illustrates businesses need for additional transportation options for employees.

Table 55: Key Insights

The respondents answered to the question: What would you, as a business owner/manager, like to see with transportation in the future?"

• The only response received was regarding adding bus stops.

Notable Comments:

"Bus stop"

Final Insights and Analysis of Data: Businesses

Although a low number of businesses responded to the survey, businesses are typically located within the City of Athens and Nelsonville. The majority of zero vehicle home are located outside of the cities of Athens and Nelsonville creating potential employees with a barrier to employment.

The limited capacity in relations to service days and times of public transportation makes it difficult for potential employees to maintain reliable transportation. This is even more difficult for businesses looking to hire weekend and second shift staff.

Financial barriers also make it difficult for potential employees to access and use private or public transportation. Programs that support gas vouchers or free and reduced fares for low-income individuals would be beneficial to employees.

Many businesses are unaware of how to tackle the problem of employee transportation and could benefit from additional information about available transportation resources and options in Athens County.

Expansion of transportation services is needed to ensure that potential employees living in high poverty rural settings have reliable means of transportation in order to gain employment. Exploration of partnerships and gaps in services is needed.

Strategies and Goals:

- Expansion of services on weekends, late nights, and coverage area
- Further education to area businesses regarding transportation options
- Exploration of available partnerships with social service organizations

Athens County Express Transportation Survey

For respondents who did not want to complete the entire survey the following open-ended question was posed to them, "Tell us about public/private transportation, complete streets ideas, bike path/lanes, EV chargers, electric scooters, anything you want! What barriers do you have with transportation? What do you want to see in the future with transportation?"

Notable Comments

"I would like to see Athens Transit bus provide a service route from Athens to/from Trimble, Glouster and Jacksonville. I would like to see the Tomcat Trail in Trimble Township revitalized, paved, maintained and promoted with professional signage. I would like to see the bridge across from Kroger in Trimble to be opened again to provide a route of transportation to the Trimble Park so that the community can utilize this space."

"Keep all APT lines running. Add Glouster. Run some hours on Sunday."

Final Insights and Analysis of Data: Express

Despite low response to the express survey, the results appear consistent with the majority of Athens County. Respondents mentioned expanding transportation hours and services routes, expanding and improving outdoor areas, and increasing/improving transportation signage.

Strategies and Goals:

- Expand service routes up State Route 13 toward the Glouster/Trimble areas
- Update outdoor areas including walking/biking trails
- Improved signage

• Expansion of service hours to include Sunday

Challenges to Coordinated Transportation

In addition to identifying needs, the planning committee gathered information from stakeholders and used their own professional experience to identify challenges to providing coordinated transportation services. These challenges include the following:

- Several areas of the county lack affordable transportation options to coordinate with.
- Closed-door transportation providers are unable to coordinate with public transportation providers due to funding regulations.
- Transportation providers are working at full capacities on their own and are unable to coordinate efforts.
- Communication between providers is not consistent.
- Different fares and ways of calculating fares prevent coordination of efforts.
- Public and private providers see little incentive to coordinate together.
- The impact of COVID and associated safety protocols has made collaboration among providers more difficult.
- The use of different technology amongst transportation providers.

Summary of Unmet Mobility Needs

The following table describes the identified unmet transportation needs that were identified and the method used to identify and prioritize each need. Needs are listed in order of their rank in highest to lowest priority.

Rank	Unmet Need Description	Method Used to Identify and Rank Need	
1	Expansion of Fixed-Route Services	Survey and Athens County Coordinated Plan	
		Planning Committee	
2	Extension of Service Hours	Survey and Athens County Coordinated Plan	
		Planning Committee	
3	Additional Capacity for Door-to-Door Services,	Survey and Athens County Coordinated Plan	
	Especially Accessible Services	Planning Committee	
4	Affordable Fares	Survey and Athens County Coordinated Plan	
		Planning Committee	
5	Implementation of the Athens Active	Athens County Coordinated Plan Planning	
	Transportation Plan	Committee	
6	Continuation of Mobility Management	Athens County Coordinated Plan Planning	
	Program	Committee	
7	Addressing Energy and Environmental	Survey and Athens County Coordinated Plan	
	Concerns	Planning Committee	
8	Bike Path and Trail Extensions	Survey and Athens County Coordinated Plan	
		Planning Committee	
9	Out of County Transportation Options	Survey and Athens County Coordinated Plan	
		Planning Committee	
10	Coordination of Services	Survey and Athens County Coordinated Plan	
		Planning Committee	

Exhibit 1: Prioritized Unmet Mobility Needs

VI. Goals and Strategies

Developing Strategies to Address Gaps and Needs

Strategies for improving transportation for Athens County should address the service gaps and user needs identified in this plan, if they are to be effective. As described, the gaps and unmet needs were based on information obtained from geographic analysis, the attendees participating in the meetings, and responses to the public survey.

Based on information gathered throughout the planning process, HAPCAP developed the following strategies to address the gaps and unmet transportation needs. Priority levels are assigned by considering the primary funding sources that could be available to support plan implementation compared to the importance of meeting this unmet need expressed by the public and stakeholders. Not all strategies are activities specifically eligible for funding under the existing programs, nor is it guaranteed that sufficient funding will be available to achieve every strategy identified. In addition, the local stakeholders will need to provide support and commit to pursuing the strategies if they are to be accomplished. Nonetheless, these strategies have been tailored to 10 of the identified primary gaps and needs.

Below is an outline describing the prioritized strategies to address each of the identified unmet transportation needs and gaps in service.

Goal #1:

EXPANSION OF FIXED-ROUTE SERVICES THROUGHOUT THE COUNTY

Need(s) Being Addressed: Unavailability of affordable public transportation services connecting residents to job access, health care, social events, shopping and educational opportunities.

Strategy:

Implement an expansion of fixed-route services to connect rural areas of the county to resources in the cities.

Timeline for Implementation: Present to January 2026

Action Steps:

- Identify and document the need for expansion of services. Include the project in the local Coordinated Transportation Plan.
- Continued outreach of expansion of services with local governments, businesses, individuals and organizations.
- Create a pilot project based on data and public input.
- Identify funding sources.

Parties Responsible for Leading Implementation: Athens County, City of Athens, Hocking Athens Perry Community Action, Athens Public Transit, various city, village, and township officials. Parties Responsible for Supporting Implementation: Ohio Department of Transportation, Federal Transit Administration Resources Needed: Funding, staff time, contract services, building space, vehicles, additional drivers, publications or printing, local cash, technology, capital needs

Potential Cost Range: Dependent on routes and frequency of services

Potential Funding Sources: Federal 5311 program, State of Ohio general funds, Ohio Elderly and Disabled Fare Assistance Program, Athens County Department of Job and Family Services route support, City of Athens income tax matching funds, local fare reimbursements, local service contracts, transportation tax levy.

Performance Measures/Targets:

- A completed pilot budget of the project
- Application of funding sources completed
- Expansion of services

Goal #2: EXTENSION OF SERVICE HOURS

Need(s) Being Addressed: Current public transportation service hours are limited in the morning, evening, and weekends. Commuters and students cannot utilize the services due to service times and there are few affordable transportation options that operate on the weekends.

Strategy:

Extend service hours of fixed-route services and door-to-door van services to cover early morning hours, later evening hours, and on the weekend, especially Sunday.

Timeline for Implementation: Present to January 2026

Action Steps:

- Identify and document the need for an extension of service hours.
- Create a pilot project based on data and public input.
- Continued outreach and support for extension of service hours.
- Identify potential funding opportunities and partnerships.

Parties Responsible for Leading Implementation: Athens County, City of Athens, Hocking Athens Perry Community Action, Athens Public Transit, Athens on Demand Transit

Parties Responsible for Supporting Implementation: Ohio Department of Transportation, Federal Transportation Administration, Athens County Job and Family services, Athens County Board of Developmental Disabilities, local businesses and organizations.

Resources Needed: Funding, staff time, contract services, vehicles, additional drivers, building space, publications and printing, local cash, technology, capital needs

Potential Cost Range: Dependent on transportation provider type and time extensions.

Potential Funding Sources: Contract revenue, ODOT 5311 Operations, Ohio Developmental Disabilities Council, Athens County Board of Developmental Disabilities, Athens County Job and Family services, transportation tax levy, and other community grants.

Performance Measures/Targets:

- Include supporting data in the Coordinated Plan.
- A completed pilot budget of the additional capacity.
- Application of funding sources completed.
- Extension of service hours.

Goal #3:

ADDITIONAL CAPACITY OF DOOR-TO-DOOR VAN SERVICES, ESPECIALLY ACCESSIBLE SERVICES

Need(s) Being Addressed: Accessible, public, and affordable door-to-door van services are currently running at full capacity making it difficult for residents to schedule services, including seniors and disabled individuals.

Strategy:

Implement additional vans and drivers into current accessible, public, and affordable door-to-door van services. Continue coordination of services between transportation providers.

Timeline for Implementation: Present to January 2026

Action Steps:

- Identify and document the need for additional capacity of accessible, public, and affordable, door-to-door van services.
- Create a pilot project based on data and public input.
- Continued outreach and support for additional capacity of services.
- Identify potential funding opportunities and partnerships.

Parties Responsible for Leading Implementation: Athens County, City of Athens, Hocking Athens Perry Community Action, Athens on Demand Transit, United Seniors

Parties Responsible for Supporting Implementation: Ohio Department of Transportation, Federal Transportation Administration, Athens County Job and Family services, Athens County Board of Developmental Disabilities

Resources Needed: Funding, staff time, contract services, vehicles, additional drivers, building space, publications and printing, local cash, technology, capital needs

Potential Cost Range: Dependent on level of capacity added.

Potential Funding Sources: Contract revenue, ODOT 5311 Operations, Ohio Developmental Disabilities Council, Athens County Board of Developmental Disabilities, transportation tax levy and other community grants.

Performance Measures/Targets:

- Identify the amount of additional capacity needed
- A completed pilot budget of the additional capacity
- Application of funding sources completed
- Addition of capacity

Goal #4:

AFFORDABLE FARES FOR TRANSPORTATION SERVICES

Need(s) Being Addressed: Low-Income families and individuals, seniors, and individuals with disabilities are currently unable to utilize transportation options due to financial restrictions.

Strategy:

Conducting outreach for individuals and social service agencies about current affordable transportation options. Collect data and support for lowered or free fares in partnership with transportation providers and their funding sources.

Timeline for Implementation: Current to January 2026

Action Steps:

- Document need of lowered or free fares
- Conduct outreach of lowered or free fares
- Create a pilot project
- Identify potential funding sources

Parties Responsible for Leading Implementation: Athens County, Hocking Athens Perry Community Action, City of Athens, other social service agencies.

Parties Responsible for Supporting Implementation: Local transportation providers and funding sources

Resources Needed: Funding, staff time, contract services, vehicles, building space, publications and printing, local cash, technology, capital needs

Potential Cost Range: Dependent on project scale

Potential Funding Sources: Contract revenue, ODOT 5311 Operations, Ohio Developmental Disabilities Council, Athens County Board of Developmental Disabilities, Athens County Job and Family services, COVID-19 recovery funding, transportation tax levy, and other community grants.

Performance Measures/Targets:

- Completion of needs study.
- Completion of budget and funding needed to reduce fares.
- Application and awarding of funding.
- Completion of lowered or free fares.

Goal #5: IMPLEMENTATION OF THE ATHENS COUNTY ACTIVE TRANSPORTATION PLAN

Need(s) Being Addressed: Lack of education, infrastructure, planning & policy, and data initiatives related to active transportation and complete streets policies.

Strategy:

The Athens County Active Transportation Plan was created by the Athens County Active Transportation team with the assistance of the Ohio Department of Health and the Ohio Department of Transportation. The plan is dedicated to increasing the safety of active transportation users and increase the number of Ohioans participating in active transportation. This plan includes a variety of goals such as implementing Complete Streets policies, installing bus stops and benches, improving sidewalk and crosswalk, and expanding bike path and lane infrastructure. A copy of this plan can be found in the appendix of this document.

Timeline for Implementation: Present to completion of goals

Action Steps:

- Update the Active Transportation Plan with a local team.
- Conduct outreach, education, and advocacy regarding the Active Transportation Plan.
- Collect data and evaluation measures.

Parties Responsible for Leading Implementation: Athens County Active Transportation Team

Parties Responsible for Supporting Implementation: Athens County, cities and municipalities within Athens County, Hocking Athens Perry Community Action, Athens City County Department of Public Health, Ohio Department of Transportation, Ohio Department of Health

Resources Needed: Funding, staff time, building space, publications and printing, local cash, capital needs

Potential Cost Range: Dependent on projects currently underway.

Potential Funding Sources: Ohio Department of Natural Resources, Ohio Department of Health, Sisters of St. Joseph, City of Athens, Athens County, Buckeye Hills Regional Transportation Planning Organization, transportation tax levy, and other community grants.

Performance Measures/Targets:

- Track amount of Active Transportation related events
- Increase in amount of transportation signage
- Funding awarded for projects
- Miles of infrastructure created
- Amount of Active Transportation policies passed

Goal #6: CONTINUATION AND EXPANSION OF ATHENS MOBILITY MANAGEMENT PROGRAM

Need(s) Being Addressed: There is a lack of knowledge about local and regional transportation options. The county's transportation needs are often under-reported and not sufficiently documented. Coordination between existing services is necessary to help streamline resources and improve county transportation options. More advocacy for transportation at the local and state levels is essential to maintain and develop transportation locally and regionally. There is a need to expand the Mobility Management Program to accomplish the county's goals and advance transportation in the region.

Strategy:

Survey results have shown an overall lack of knowledge of current transportation services available. The mobility program will continue to educate the community, perform transit training, help connect individuals to transportation options, advocate for transportation both locally and at the state level, and encourage the coordination of services in the region. The Mobility program will continue to spearhead Athens County as a representative for regional efforts.

Timeline for Implementation: Present to completion of goals

Action Steps:

- Increase understanding and awareness of community transportation needs
- Increase awareness of current community transportation options and programs
- Ensure that transportation consideration is included in local and regional planning activities
- Increase local capacity for transportation services
- Assist individuals with accessing all community transportation options
- Engage with community leaders to develop strategies enabling transportation to better evolve with developing technologies.
- Advocate for transportation at the local and state level.

Parties Responsible for Leading Implementation: Athens Mobility Manager, Hocking Athens Perry Community Action

Parties Responsible for Supporting Implementation: Athens County, City of Athens, Athens County Children Services, Athens County Board of Developmental Disabilities, Ohio Department of Transportation

Resources Needed: Continued funding of Mobility Management grant.

Potential Cost Range: \$100,000 - \$150,000

Potential Funding Sources: Ohio Department of Transportation, Athens County, City of Athens, Athens County Children Services, Athens County Board of Developmental Disabilities, transportation tax levy, and other community grants.

Performance Measures/Targets:

- Quarterly mobility reports
- Increase of transportation use
- Completion of goals as listed in the Athens County Coordinated Transportation Plan

Goal #7:

ADDRESSING ENERGY AND ENVIRONMENTAL CONCERNS

Need(s) Being Addressed: The need to reduce pollution and traffic and to develop innovative 'green' transportation initiatives and vehicles.

Strategy:

In order to reduce pollution and traffic Athens County will encourage through infrastructure and policy change carpooling, use of public transportation, walking, bicycling, and using multi-modal forms of transportation. Exploring grant opportunities to develop innovative 'green' transportation initiatives and invest in 'green energy' vehicles. Work with community leaders and energy organizations to create a more robust electric vehicle (EV) infrastructure network. Create strategies to enable transportation to evolve with developing technologies.

Timeline for Implementation: December 2017 to December 2023

Action Steps:

- Foster partnership with local energy organizations
- Conduct a feasibility study
- Identify funding sources for pilot project

Parties Responsible for Leading Implementation: Clean Air Ohio, UpGrade Ohio, Southeast Ohio Public Energy Council (SOPEC), Hocking Athens Perry Community Action

Parties Responsible for Supporting Implementation: Athens County, Ohio Department of Transportation, Rural Action

Resources Needed: Funding, staff time, vehicles, local cash, technology, training, capital needs

Potential Cost Range: Dependent on project

Potential Funding Sources: Clean Fuels Ohio, UpGrade Ohio, Ohio Department of Transportation, Ohio Department of Natural Resources, Environmental Protection Agency, Department of Energy

Performance Measures/Targets:

- Award of funding applications.
- Completion of feasibility studies.
- Number of vehicles converted to green vehicles.
- Increase of multi-modal active transportation use.
- Expand current electric vehicle (EV) infrastructure network.

Goal #8:

EXPANSION OF BIKE PATHS AND TRAILS THROUGHOUT THE COUNTY / CONNECTING TO A STATE-WIDE SYSTEM

Need(s) Being Addressed: Lack of bike path connectivity to rural areas of Athens County resulting in unsafe walking and biking conditions, and a lack of access to active transportation opportunities.

Strategy 1:

Many rural roads serve high-speed traffic and, in some cases, high volumes of motor traffic containing a significant proportion of large trucks. Sharing narrow roads with such traffic can be unpleasant and dangerous. The expansion of bike paths and trails connecting to villages and rural communities will provide safe and active access to social service agencies, places of employment, medical centers, educational institutions, and food access. Physical inactivity is one of the major contributing factors to health problems. By expanding bike trails throughout Athens County residents and tourists will be able to access different communities for travel or leisure while experiencing improved health and quality of life.

Timeline for Implementation: Present to January 2025

Action Steps:

- Identify and document the need for extensions of the bike path
- Continue outreach and education on bike path safety and need
- Identify funding resources for mapping and creation of project
- Apply for funding sources
- Extend the current bikeway system to rural areas in the county

Parties Responsible for Supporting Implementation: Athens County, Ohio Department of Natural Resources, Ohio Department of Transportation, Rails to Trails, Hockhocking Adena Bikeway, and Bailey's Trail System

Resources Needed: Funding, staff time, publications and printing, local cash, technology, capital needs, and other community grants

Potential Cost Range: Dependent on extension.

Potential Funding Sources: Ohio Department of Transportation, Ohio Department of Natural Resources, Athens County, Athens City

Performance Measures/Targets:

- Completion of needs study
- Completion of potential mapping out of project
- Award of funding
- Completion of extensions

Goal #9

OUT OF COUNTY TRANSPORTATION OPTIONS

Needs(s) Being Addressed: Unavailability of affordable public transportation services connecting residents out of county job access, health care, social events, shopping and educational opportunities.

Strategy 1:

Implement expanded affordable services outside Athens County and educate community members of existing services.

Timeline for Implementation: Current to December 2023

Action Steps:

- Identify and document needs for out of county services. Include projects in the local Coordinated Transportation Plan.
- Continued outreach for out of county services with local governments, businesses, individuals and organizations.
- Create a pilot project based on data and public input.
- Identify funding sources.

Parties Responsible for Leading Implementation: Athens County, Athens City, Hocking Athens Perry Community Action, Athens Public Transit, Athens On Demand Transit

Parties Responsible for Supporting Implementation: Ohio Department of Transportation, Federal Transit Administration, Athens County Board of DD, Ohio DD Council, and other social service agencies.

Resources Needed: Funding, staff time, contract services, building space, vehicles, additional drivers, publications or printing, local cash, technology, capital needs

Potential Cost Range: Dependent on routes, distance of travel, and frequency of services

Potential Funding Sources: Federal 5311 program, Ohio DD Council, State of Ohio general funds, local fare reimbursements, local service contracts, transportation tax levy and other community grants.

Performance Measures/Targets:

- A completed pilot budget of the project
- Application of funding sources completed
- Expansion of services

Goal #10:

COORDINATION OF EFFORTS AND SERVICES

Need(s) Being Addressed: Overlapping of services and efforts result in gaps throughout the community and within transportation providers.

Strategy 1:

A coordination of efforts and services would allow more vehicles to travel to more areas of the County and potentially provide rides to more individuals. It may also reduce costs and save resources. As several transportation providers require training and safety certifications for their staff a coordination of services would allow all providers to receive this collectively and potentially provided by a provider.

Timeline for Implementation: Present to completion of goals

Action Steps:

- Foster partnership with local transportation providers
- Create, update and publish a provider resource directory
- Utilize the information in the Coordinated Transportation Plan to identify gaps and coordination possibilities
- Begin a coordination of efforts and services

Parties Responsible for Leading Implementation: The Athens-Hocking Mobility Management Program, Hocking Athens Perry Community Action

Parties Responsible for Supporting Implementation: Ohio Department of Transportation, local transportation providers

Resources Needed: Funding, staff time, local cash, technology, training

Potential Cost Range: Dependent on project

Potential Funding Sources: The Athens-Hocking Mobility Management Program

Performance Measures/Targets:

- Level of responses from transportation providers
- Conducting a coordinated training event
- Conducting a coordinated ride
- Conducting a provider roundtable

VII. Plan Adoption

The Athens County Coordinated Transportation Plan was adopted by the Athens County Coordinated Transportation Planning Committee, a group of local organizations including an older adult and an individual with a disability.

The plan draft was open for public comment for 30 days on the Athens Mobility website and shared with transportation and human service providers.

The Athens County Coordinated Plan Planning Committee voted on the adoption of this document.

Appendix A: List of Planning Committee Participants

The planning committee consists of representation from local agencies as well as participation of individuals with disabilities, older adults, and members of the general public. More information about the planning committee is available upon request by contacting

Name	Agency
Autumn Brown	Athens County Board of Developmental Disabilities
Christine Wilson	Athens County Board of Developmental Disabilities
Laura Olbers	Athens County Planner
Lindsay Place	Athens County Public Libraries
Megan Buskirk	Athens County City Department of Health
Melissa Parsons	Athens County Children Services
Paul Loge	Athens City Planner
Sarah Conley-Ballew	Rural Action, Inc.
Noah Trembly	Disabled Representative
Joyce Lewis	United Seniors of Athens
Nina Sharpe	Athens County Department of Job and Family Services
Gregg Andrews	Senior Representative

Agency Representation

In addition to participants listed above, the planning committee also included representation of older adults, people with disabilities, and members of the general public. In addition to hosting a planning committee, Hocking Athens Perry Community Action and other planning committee members also conducted a wide variety of activities designed to increase involvement of community stakeholders in identifying community resources, addressing community needs, and setting goals and priorities. More information about the efforts that occurred is available upon request. To request additional information please contact:

Bryan Hinkle – Athens-Hocking County Mobility Coordinator

Hocking Athens Perry Community Action

740-767-4500

bryan.hinkle@hapcap.org

Appendix B: List of Annual Reviews and Plan Amendments

It is required that this plan be reviewed by the planning committee annually. For more information on when the next annual review will occur, how to be involved in the annual review process or to request information on how to make changes or corrections to this plan between annual reviews, please contact:

Bryan Hinkle – Athens-Hocking County Mobility Coordinator

Hocking Athens Perry Community Action

740-767-4500

bryan.hinkle@hapcap.org

Annual Review N/A

Provide a brief description of any annual reviews that have occurred, including a summary of the review meeting and a brief summary of any changes were made.

Amendment N/A

If the plan has been amended between annual reviews, include that information here.

Appendix C: Definitions

There are several terms used throughout the plan that may be unique to transportation providers or human service agencies. The terms are defined here for reference.

Coordination – Collaborative efforts toward understanding and meeting the mobility needs in the most appropriate, cost effective, and responsive manner.

FAST Act – Congress established the funding for Federal Transit Administration programs through authorizing legislation that amends Chapter 53 of Title 49 of the U.S. Code. On December 4, 2015, President Obama signed the Fixing America's Surface Transportation (FAST) Act, reauthorizing surface transportation programs through Fiscal Year 2020.

Gaps in Service – A break in the continuity of available transportation resources such as a break between hours of operation or a break between two or more geographic areas.

Lead Agency – The organization responsible for facilitating outreach; composing a plan that meets the requirements of current Federal and State legislation; maintaining documentation from the planning process and making it available upon request; and leading stakeholders through annual reviews, amendments, and updates of the plan. The Lead Agency also is responsible for submitting the adopted Coordinated Plan and all amendments or updates to participating stakeholders and ODOT.

Planning Committee – (indicate if the planning committee has another formal name) The Planning Committee is composed of key community stakeholders. The Planning Committee members agree to actively participate in the planning process and act as the plan advisory and adopting entity.

Ridership – The total number of passengers who boarded transportation vehicles are counted each time they board a vehicle.

Section 5310 Program – Enhanced Mobility of Seniors & Individuals with Disabilities (49 U.S.C. 5310) provides Federal formula funding for the purpose of assisting private nonprofit groups in meeting the transportation needs of older adults and people with disabilities when the transportation service provided is unavailable, insufficient, or inappropriate to meeting these needs. The program aims to improve mobility for seniors and individuals with disabilities by removing barriers to transportation service and expanding transportation mobility options.

Section 5311 Program – The Formula Grants for Rural Areas program provides capital, planning, and operating assistance to states to support public transportation in rural areas with populations of less than 50,000 where many residents often rely on public transit to reach their destinations. The program also provides funding for state and national training and technical assistance through the Rural Transportation Assistance Program. Subrecipients may include state or local government authorities, nonprofit organizations, and operators of public transportation or intercity bus service.

Section 5307 Program – The Urbanized Area Formula Grants program (49 U.S.C. 5307) makes federal resources available to urbanized areas and to governors for transit capital and operating assistance in urbanized areas and for transportation-related planning. An urbanized area is an incorporated area with a population of 50,000 or more.

Transportation – Transportation is broadly defined to include traditional transit, human service agency services, on-demand (taxi-like) services, bicycle and pedestrian programs and amenities.

Unmet Transportation Needs – Transportation that is wanted or desired but is not currently available.